LOOT NFT WORLD \bigcirc



HABN Island



 \bigcirc

Vault Atoll

Isle of Fund

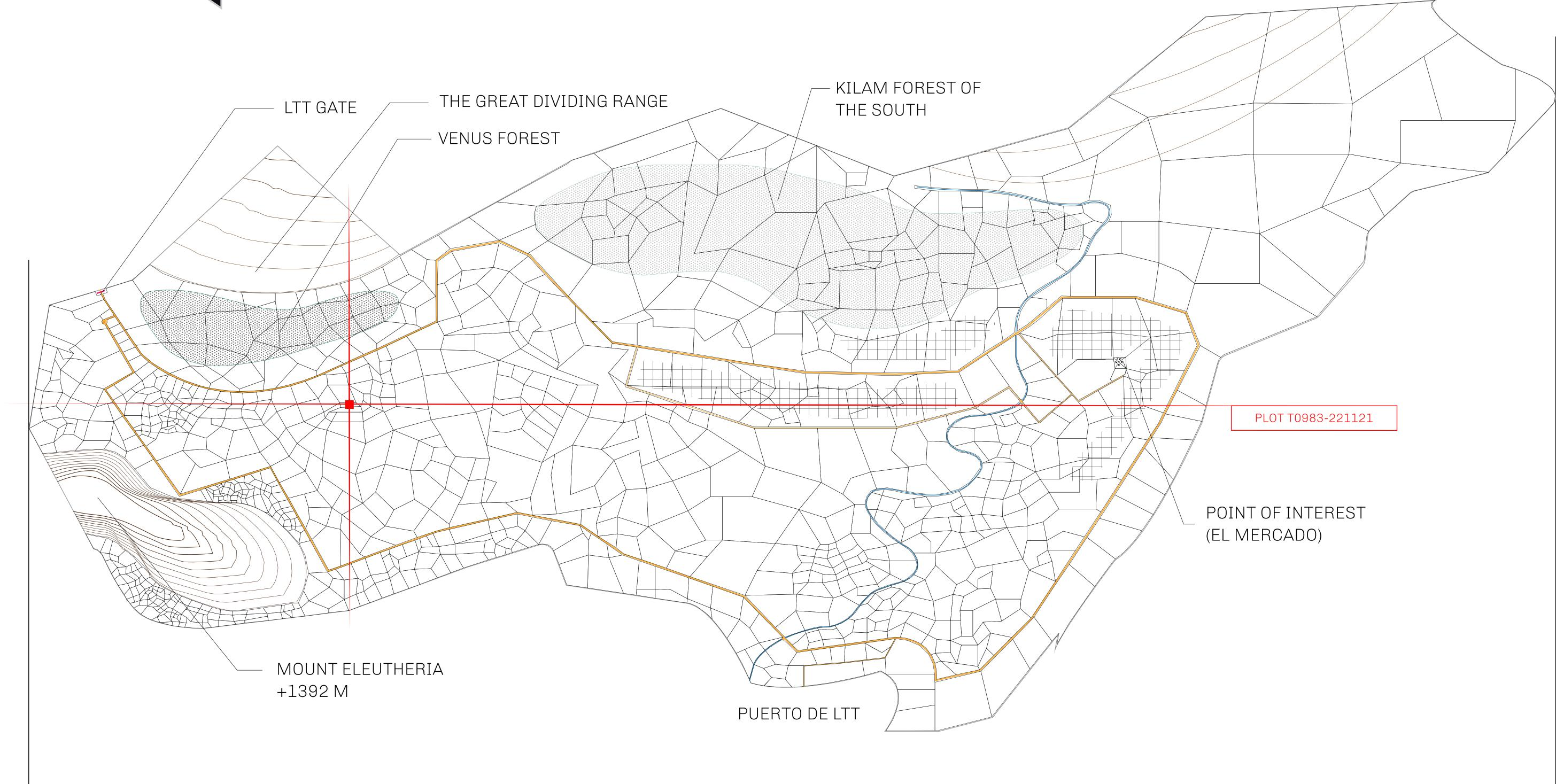






THE SPANISH ARMADA

The most flamboyant of all of the states, this Spanish-speaking territory houses a clash of cultures. From the LTT trades in the El Mercado district to the solicitations for invites to the Great Empire, and even the traveling Caravans, it is a transient place; people are always on the move on the way to the Great Empire or a trek through the Dividing Range to the Royaume De Satoshi. Commerce uses derivations of LTT such as LTTE, LTTB, and LTTC.

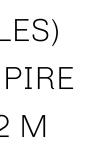


GEOGRAPHY

COASTLINE BORDERS HIGHEST POINT LOWEST POINT PLOTS SCALE


193.03 KM (119.94 MILES) OCEAN, THE GREAT EMPIRE MT ELEUTHERIA +1392 M PUERTO DE LTT O M 1045 1:50000

73.54 KM









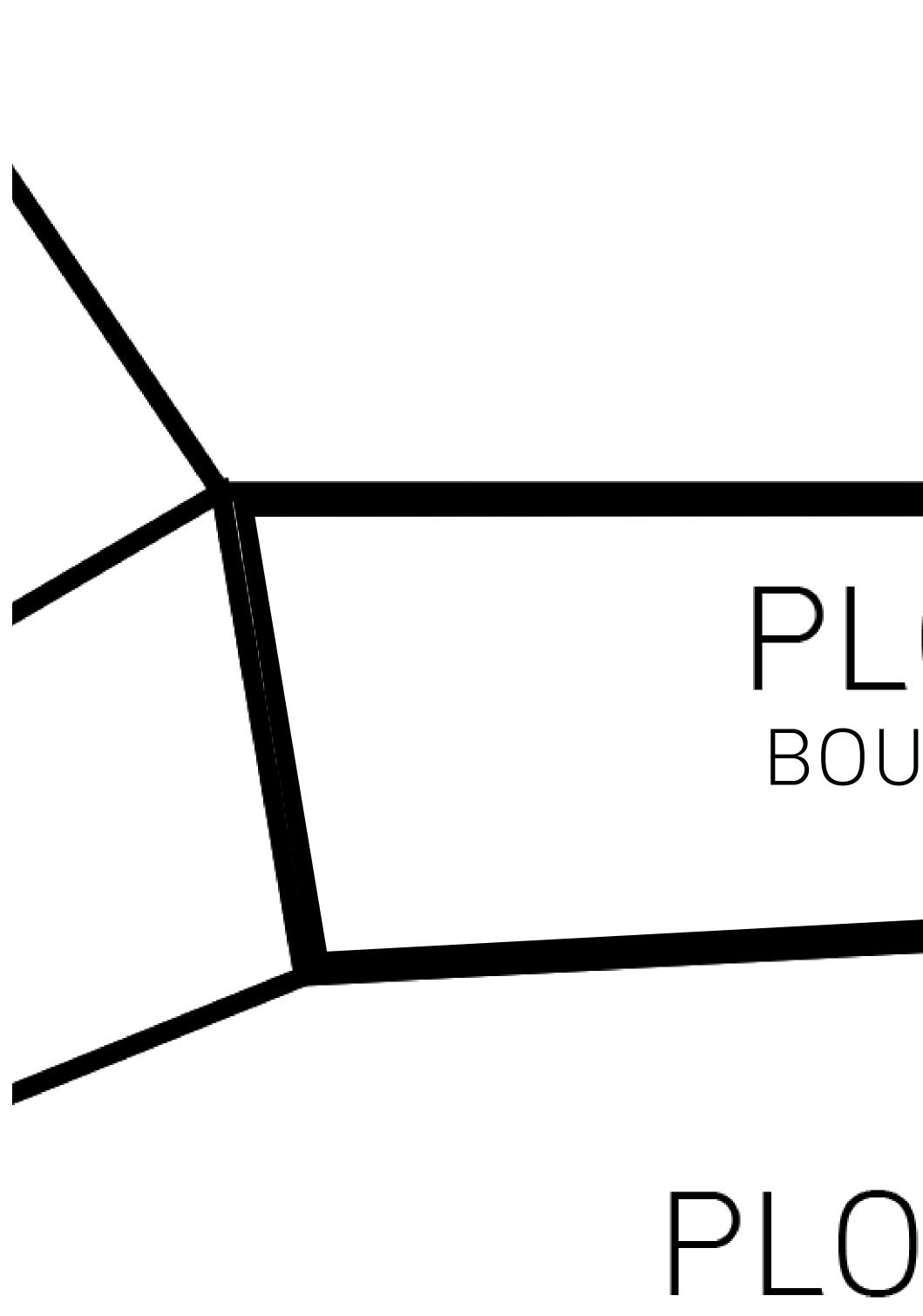
H.M. LNFT Land Registry

ADMINISTRATIVE AREA

OWNER ENTITLEMENT

TERRITORIO


Type W-T: Share of 0.1% of all BUN sales (rewarded in Credits) plus 1% of all LTT redeemed based on number of NFT Stories minted; Mint 4 NFT Stories



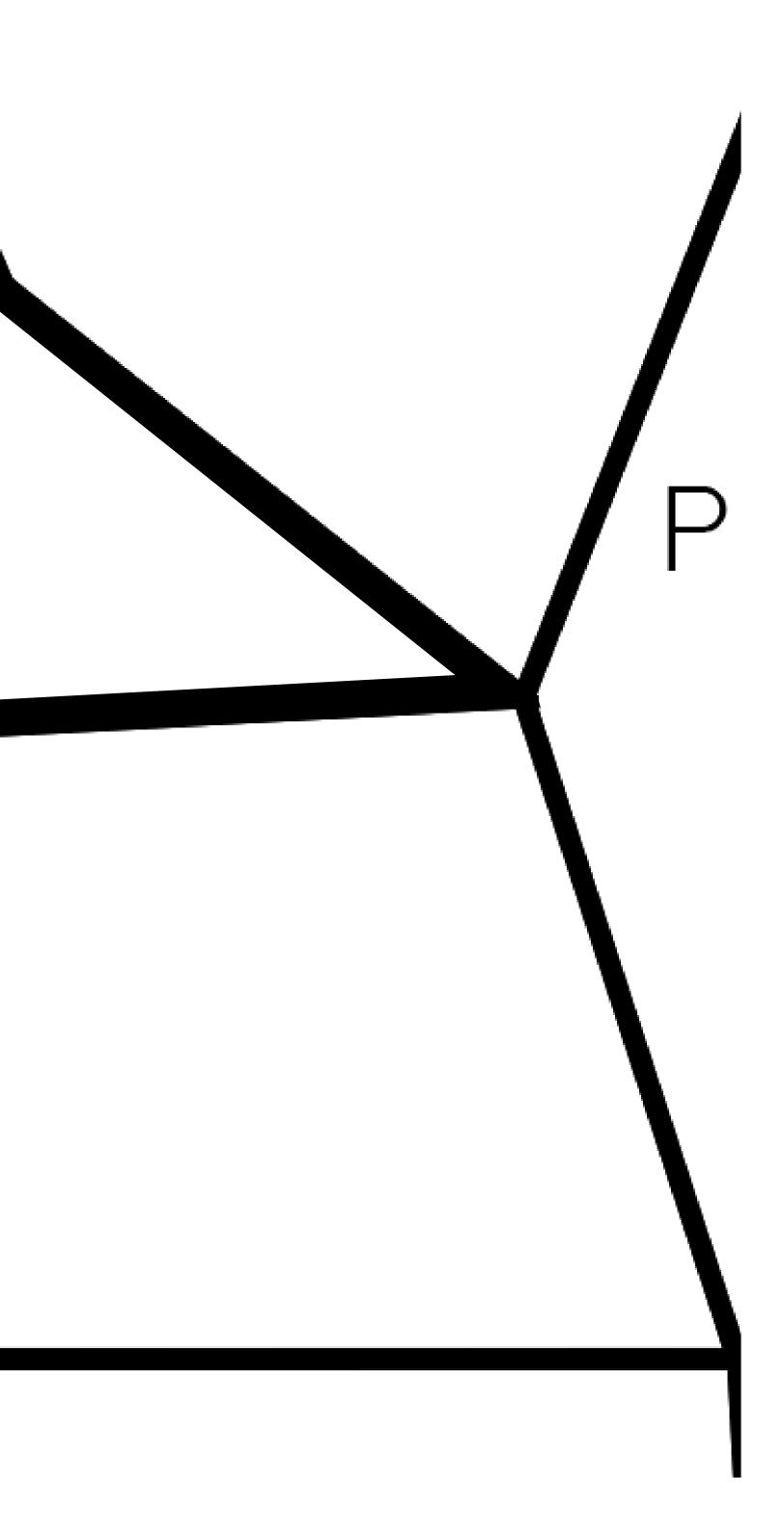
	TITLE NUMBER	
y	T0983-221121	
O LTT ST	ISSUED 22 November 2021 J.	SCALE 1/50000

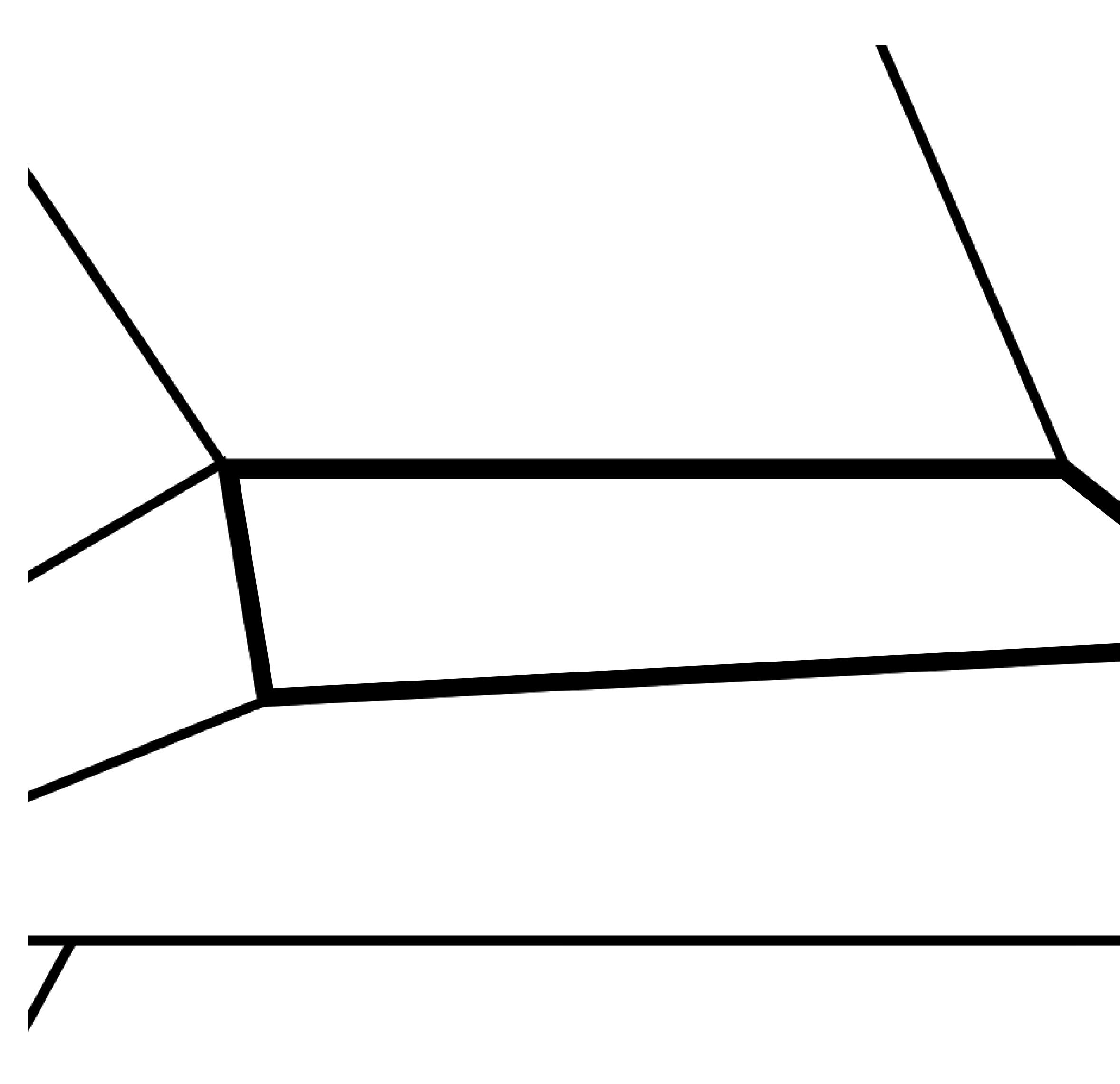
PLOT T0983 BOUNDARY: 2.25 KM

PLOT T0984



 $\$





OFFICIAL PERSPECTIVE SHEET FOR FILING

Indicate vantage point for each drawing. Copy and mark each sheet required prior to filing.

Guide - Vantage point should be indicated as shown in the diagram:

