## LOOT NFT WORLD $\bigcirc$



HABN Island



 $\bigcirc$ 

Vault Atoll

Isle of Fund

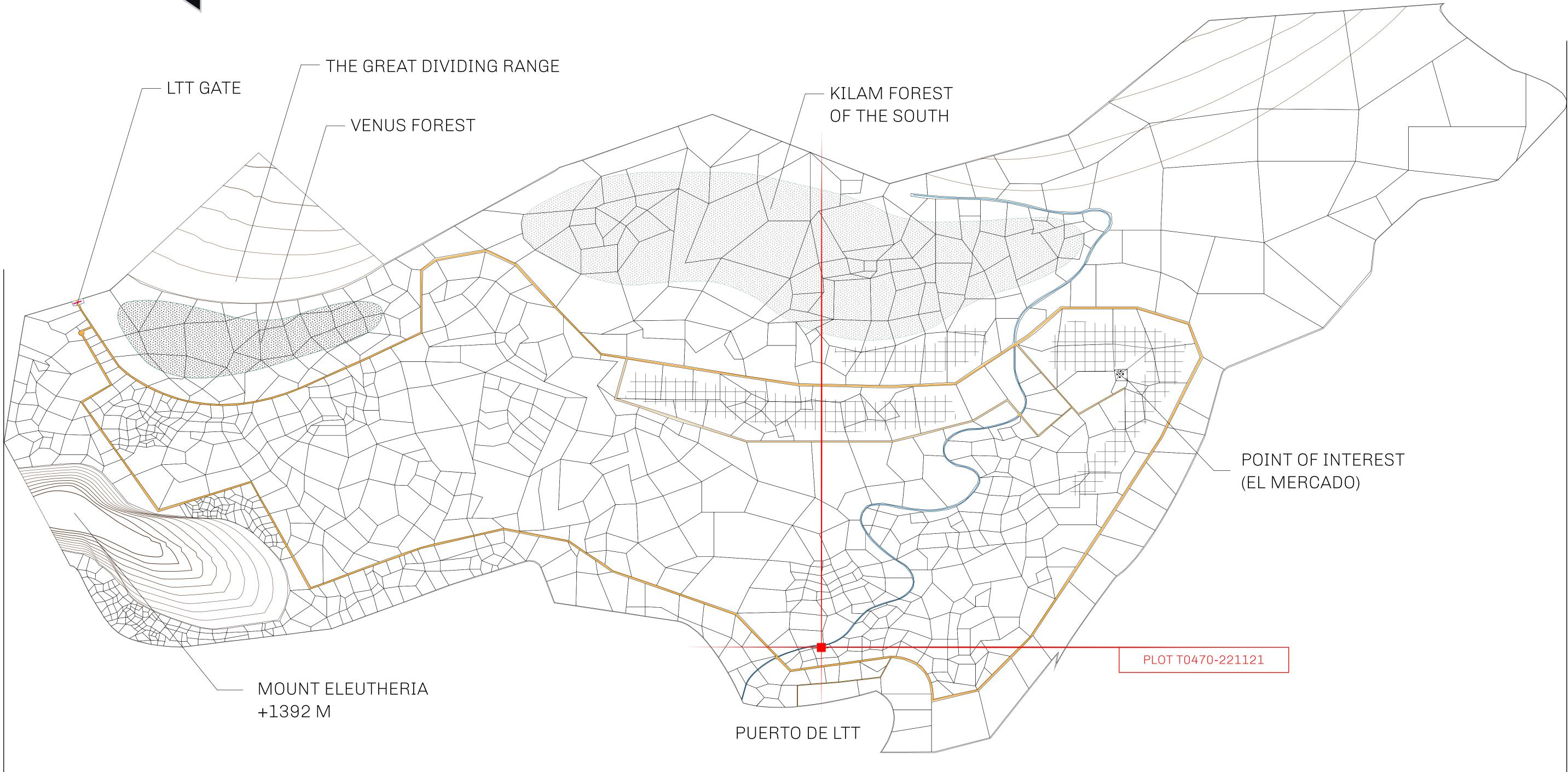






#### THE SPANISH ARMADA

The most flamboyant of all of the states, this Spanish-speaking territory houses a clash of cultures. From the LTT trades in the El Mercado district to the solicitations for invites to the Great Empire, and even the traveling Caravans, it is a transient place; people are always on the move on the way to the Great Empire or a trek through the Dividing Range to the Royaume De Satoshi. Commerce uses derivations of LTT such as LTTE, LTTB, and LTTC.

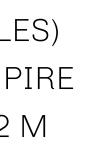


#### GEOGRAPHY

COASTLINE BORDERS HIGHEST POINT LOWEST POINT PLOTS SCALE

193.03 KM (119.94 MILES) OCEAN, THE GREAT EMPIRE MT ELEUTHERIA +1392 M PUERTO DE LTT O M 1045 1:50000

73.54 KM









### H.M. LNFT Land Registry

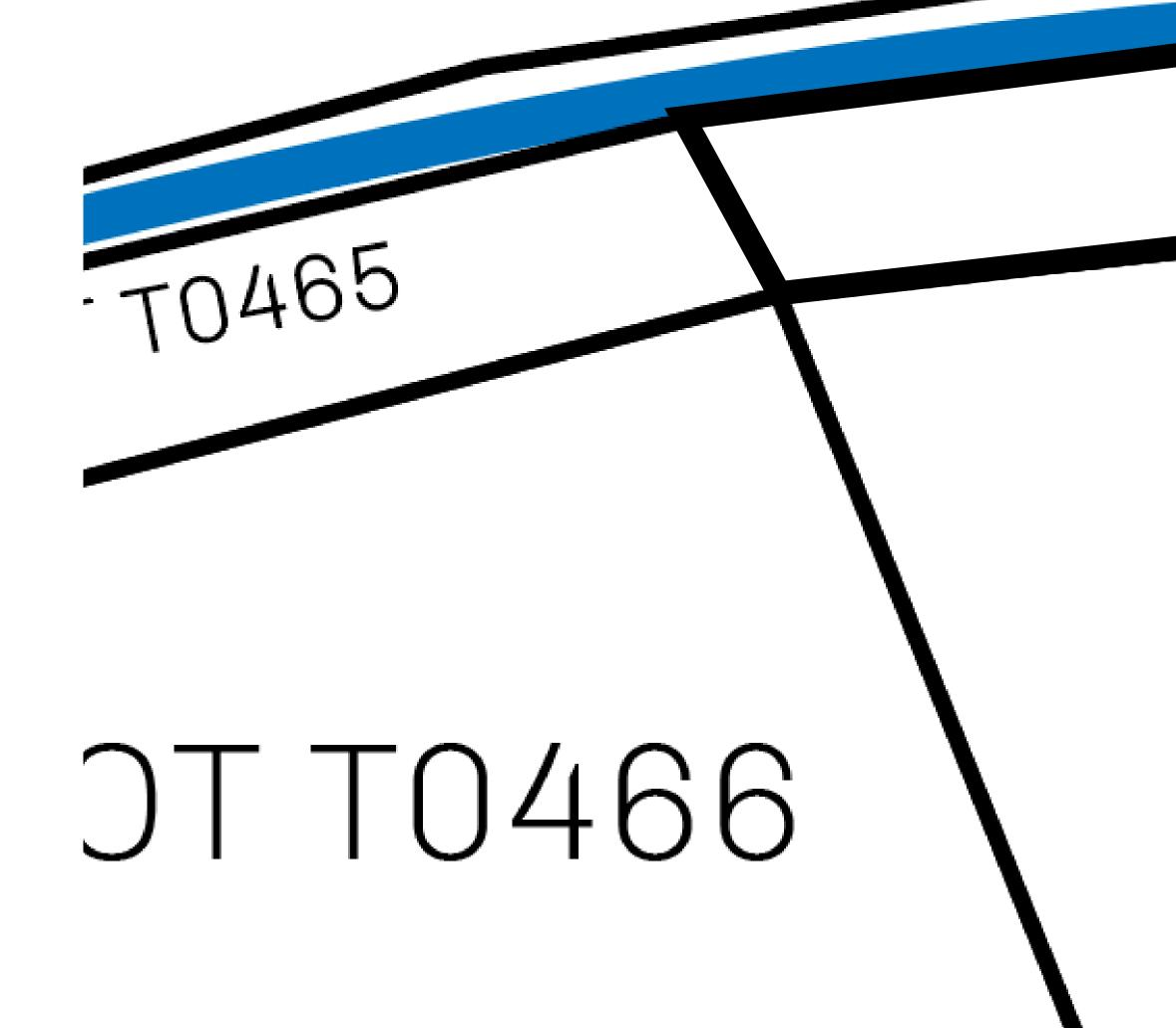
ADMINISTRATIVE AREA

OWNER ENTITLEMENT

**TERRITORIO LTT ST** 

Type W-T: Share of 0.1% of all BUN sales (rewarded in Credits) plus 1% of all LTT redeemed based on number of NFT Stories minted; Mint 4 NFT Stories

# TT0374





| y | TITLE NUMBER<br><b>T0470-221121</b> |  |
|---|-------------------------------------|--|
|   |                                     |  |


#### PLOT TO470 BOUNDARY: 2.00 KM

## PLOTT0469









OFFICIAL PERSPECTIVE SHEET FOR FILING

Indicate vantage point for each drawing. Copy and mark each sheet required prior to filing.

Guide - Vantage point should be indicated as shown in the diagram:

