# LOOT NFT WORLD $\bigcirc$



HABN Island



 $\bigcirc$ 

Vault Atoll

Isle of Fund

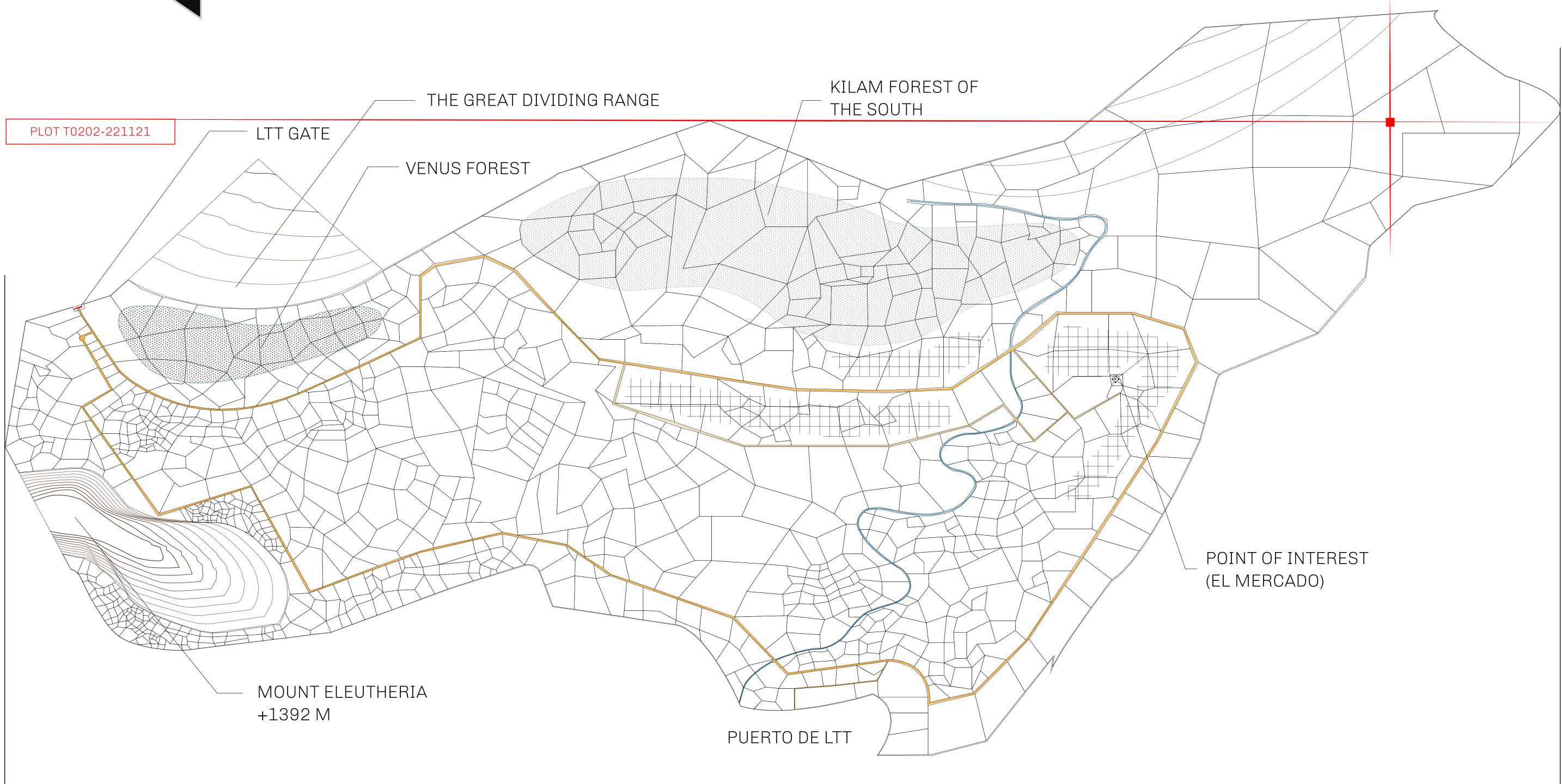






## THE SPANISH ARMADA

The most flamboyant of all of the states, this Spanish-speaking territory houses a clash of cultures. From the LTT trades in the El Mercado district to the solicitations for invites to the Great Empire, and even the traveling Caravans, it is a transient place; people are always on the move on the way to the Great Empire or a trek through the Dividing Range to the Royaume De Satoshi. Commerce uses derivations of LTT such as LTTE, LTTB, and LTTC.




#### GEOGRAPHY


COASTLINE BORDERS HIGHEST POINT LOWEST POINT PLOTS SCALE

193.03 KM (119.94 MILES) OCEAN, THE GREAT EMPIRE MT ELEUTHERIA +1392 M PUERTO DE LTT O M 1045 1:50000

73.54 KM







## H.M. LNFT Land Registry

ADMINISTRATIVE AREA


OWNER ENTITLEMENT

TERRITORIO

Type W-T: Share of 0.1% of all BUN sales (rewarded in Credits) plus 1% of all LTT redeemed based on number of NFT Stories minted; Mint 4 NFT Stories

y	TITLE NUMBER <b>T0202-221121</b>	

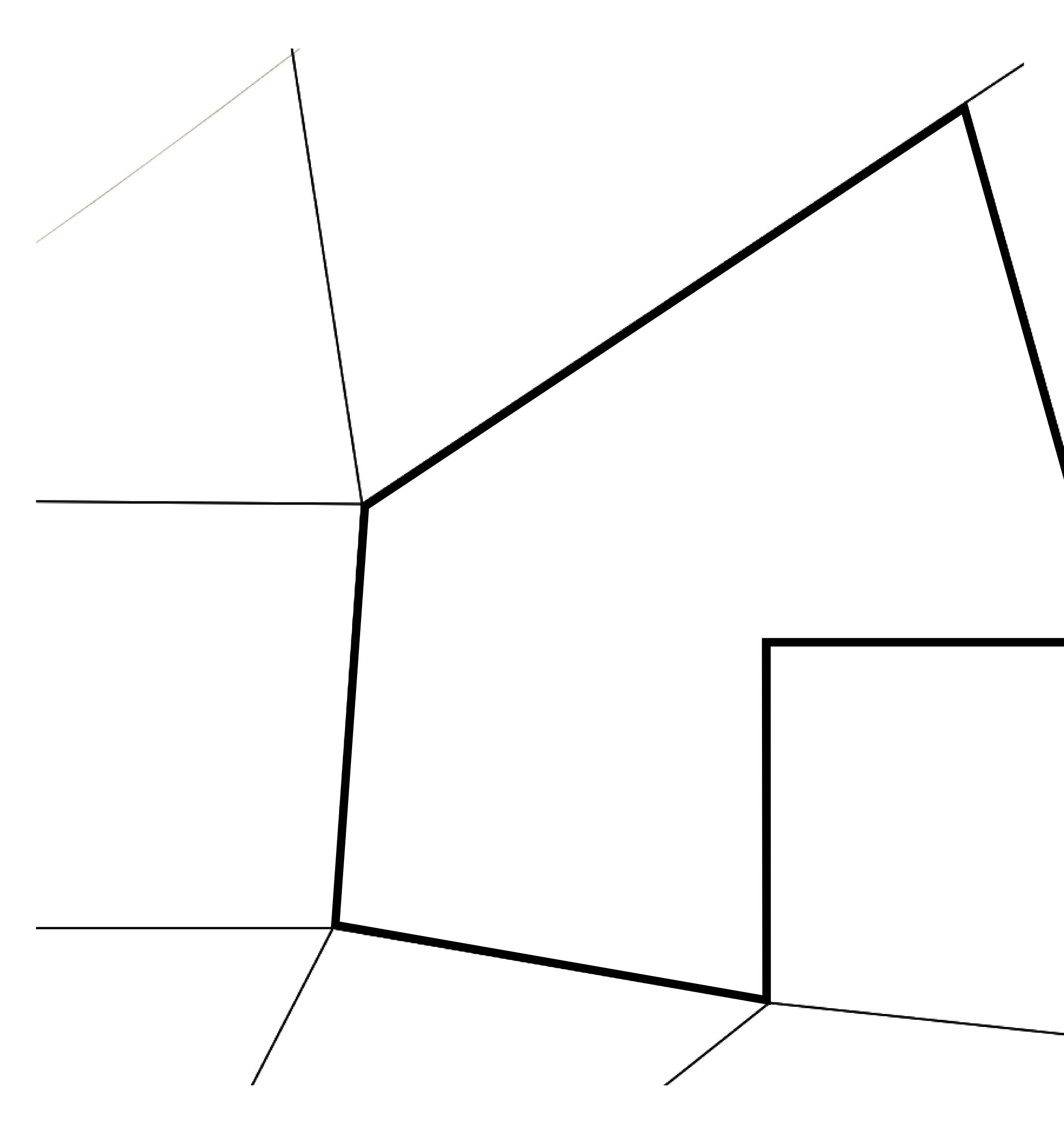
## PLOT TO202 BOUNDARY: 16.19 KM



PLOT T0204

لممممم

# PLOT T0201



### **OFFICIAL PERSPECTIVE SHEET FOR FILING**

Indicate vantage point for each drawing. Copy and mark each sheet required prior to filing.

Guide - Vantage point should be indicated as shown in the diagram:

