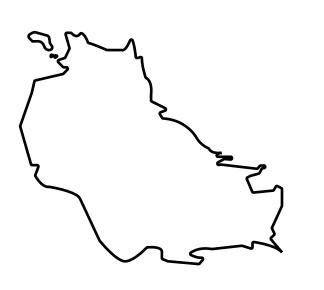
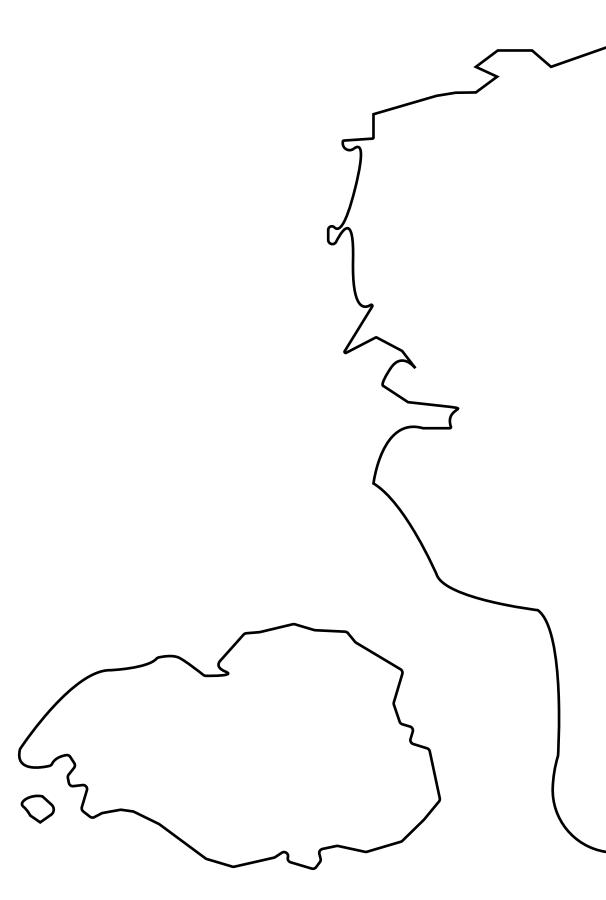
LOOT NFT WORLD \bigcirc



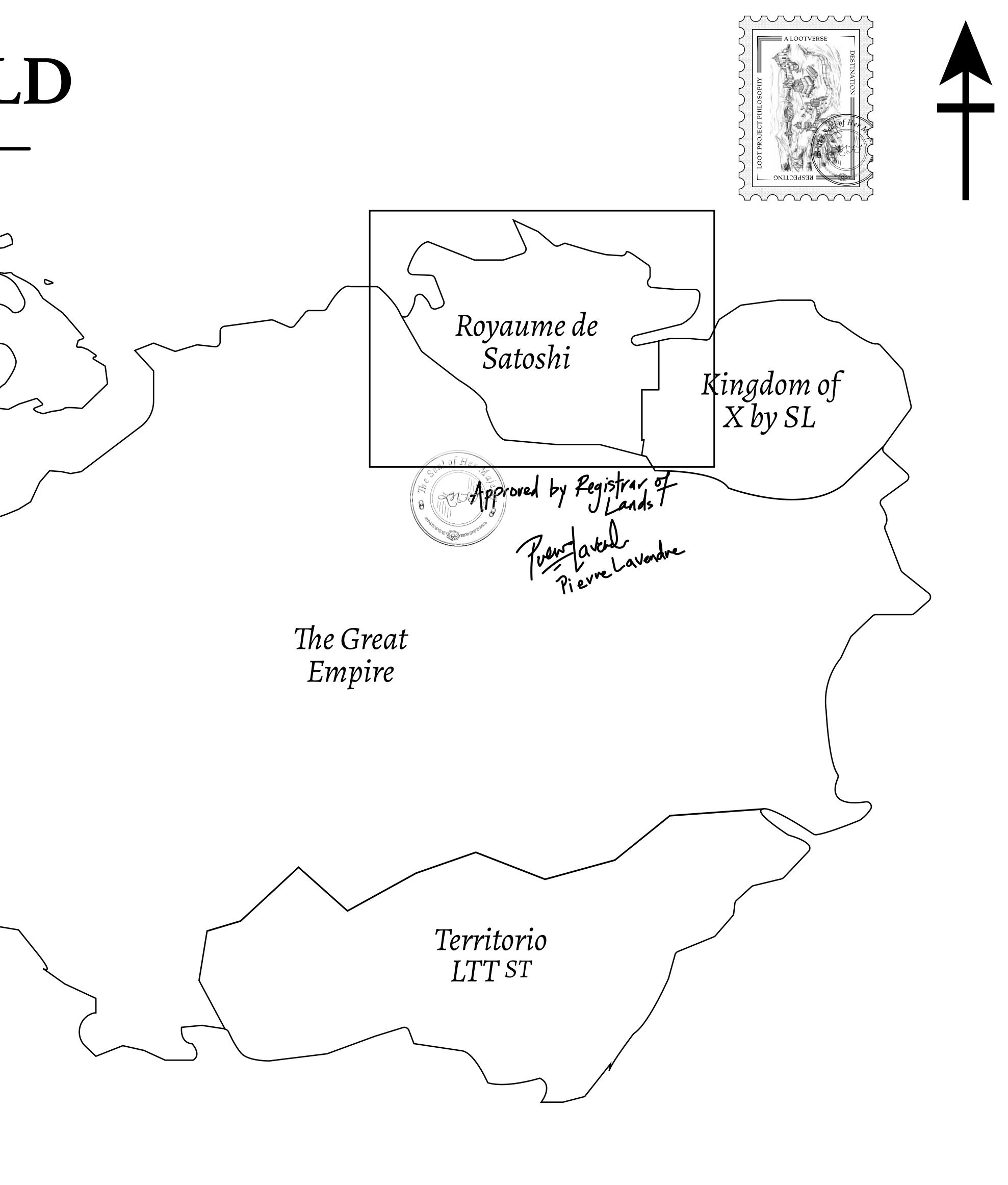
HABN Island

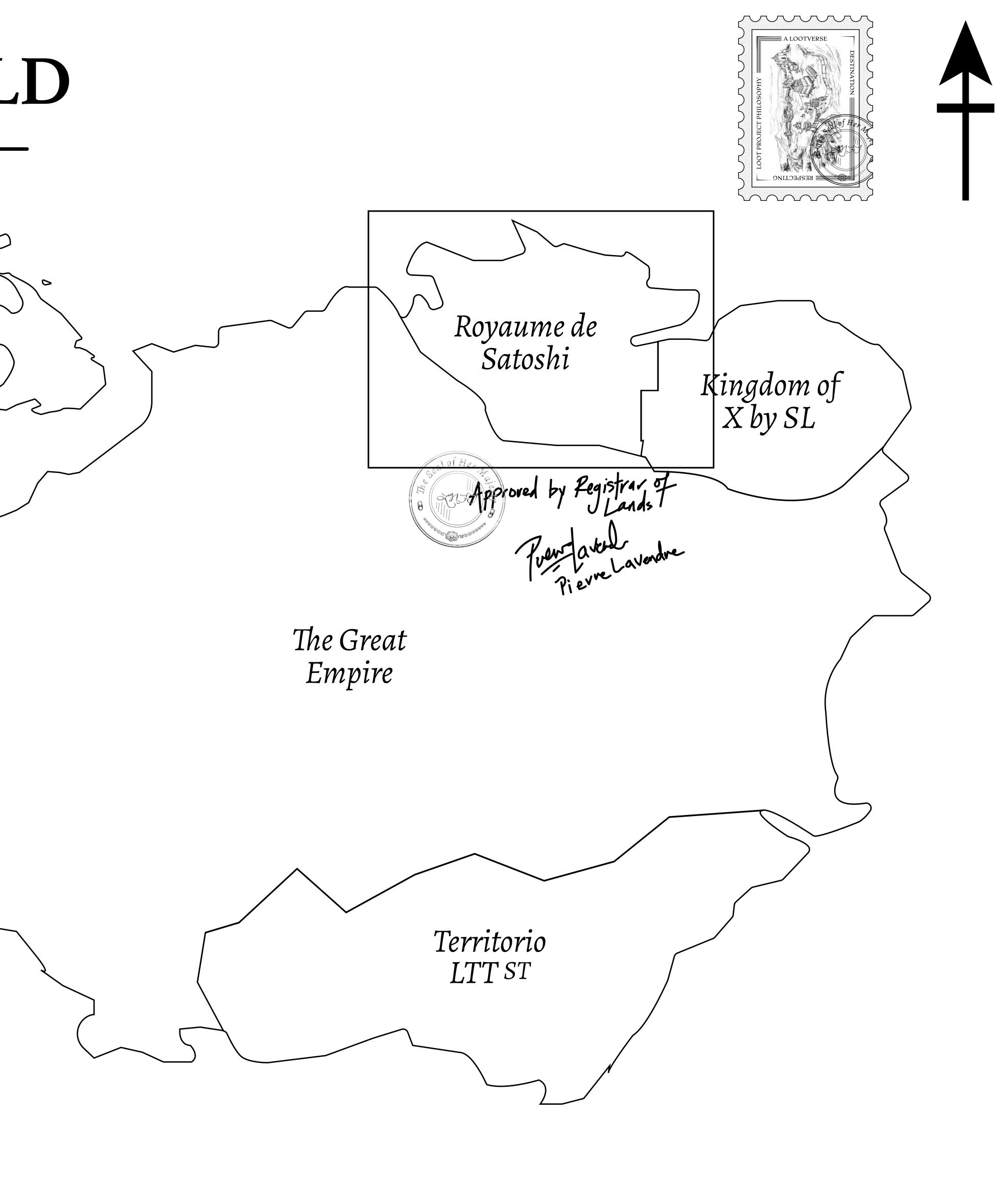


 \bigcirc

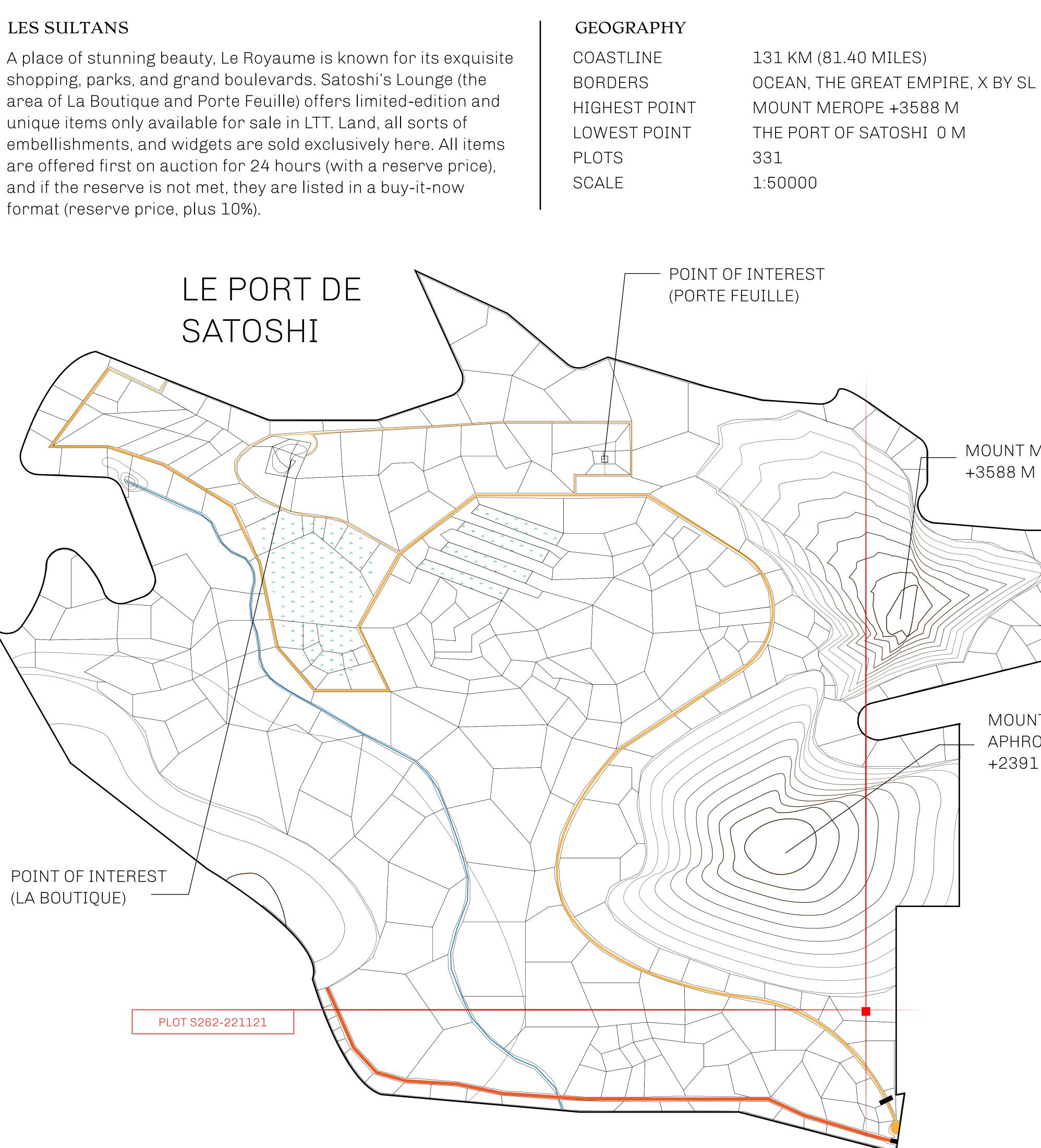
Vault Atoll

Isle of Fund













+3588 M

MOUNT APHRODITE

+2391 M

MOUNT MEROPE



H.M. LNFT Land Registry

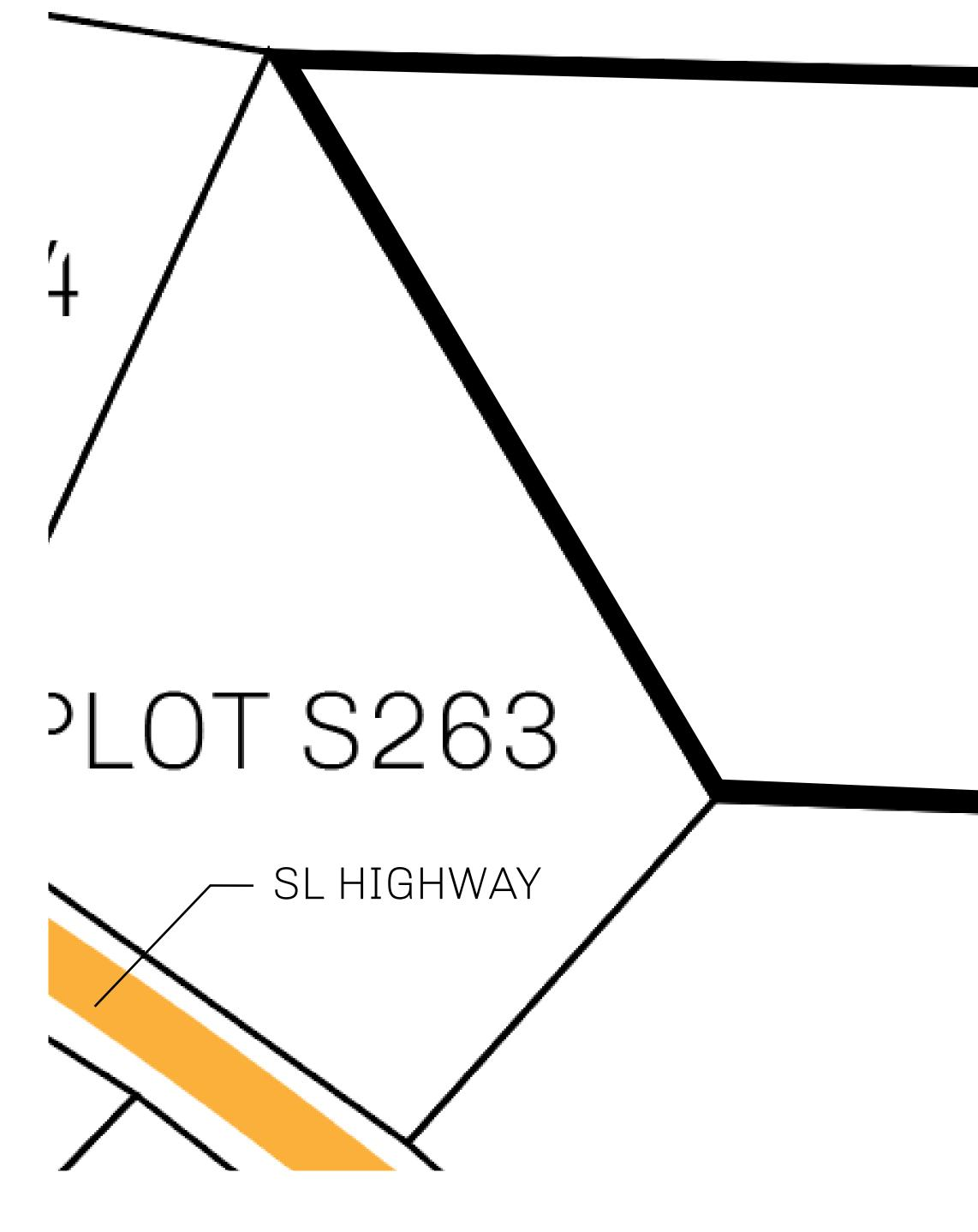
ADMINISTRATIVE AREA

OWNER ENTITLEMENT

ROYAUME DE

Type W-SL: Sh Mint 4 NFT St

> M0 APHR +23




y	TITLE NUMBER S262-221121			
Share of 1% of Stories	all LTT rec	deemed based on num	ber of NFT	Stories minted;
				OB C C C D D D D D D D D D D D D D D D D
JUNT				
RODITE				
391 M				

PLOT S262 BOUNDARY: 5.92 KM

PLOT S261







OFFICIAL PERSPECTIVE SHEET FOR FILING Indicate vantage point for each drawing. Copy and

Indicate vantage point for each drawing. Copy and mark each sheet required prior to filing.

Guide - Vantage point should be indicated as shown in the diagram:

