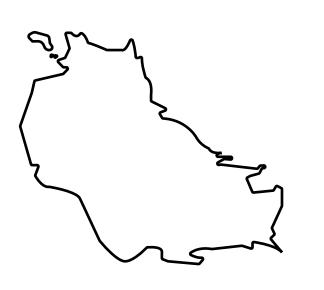
# LOOT NFT WORLD $\bigcirc$



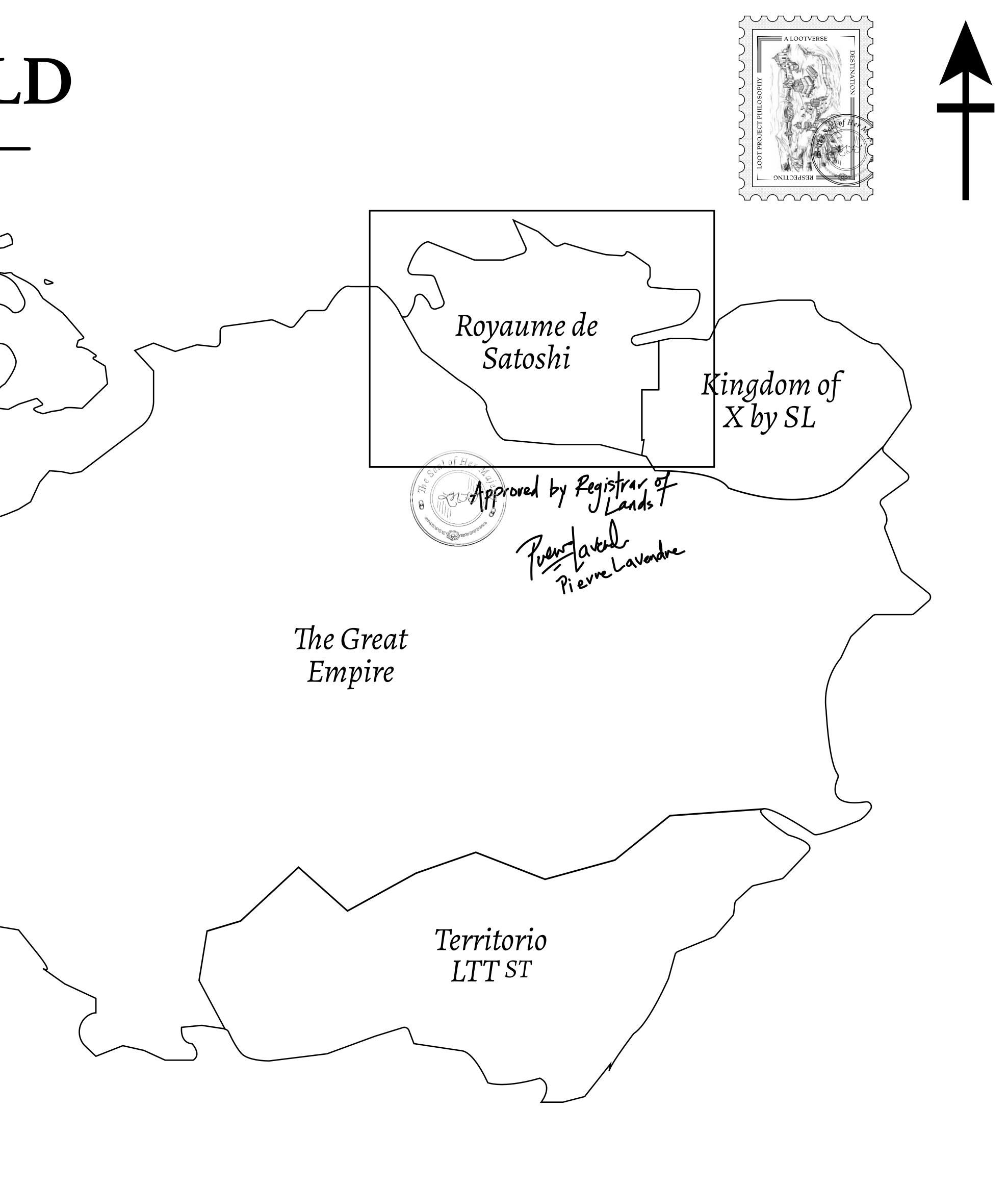
HABN Island

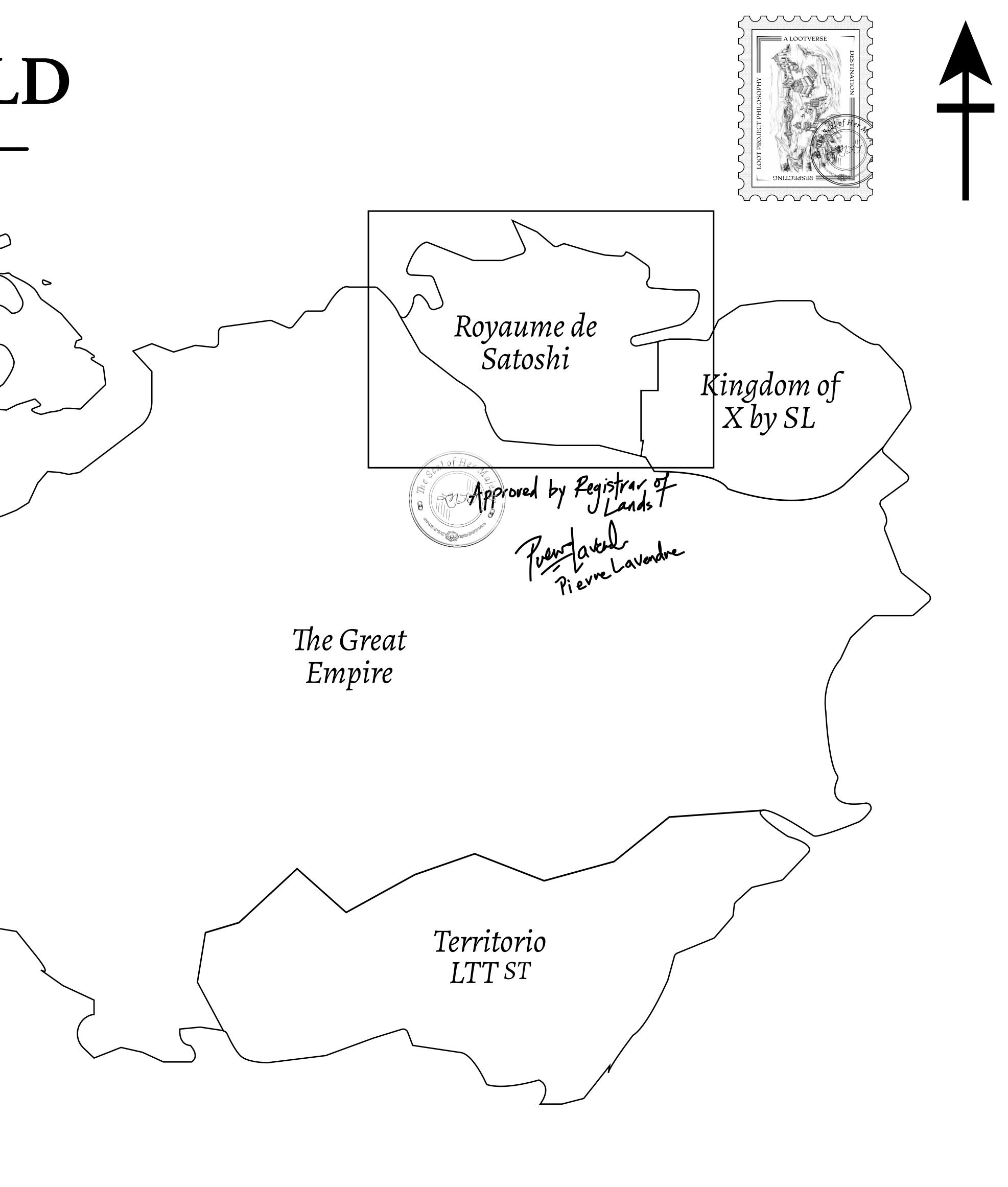


 $\bigcirc$ 

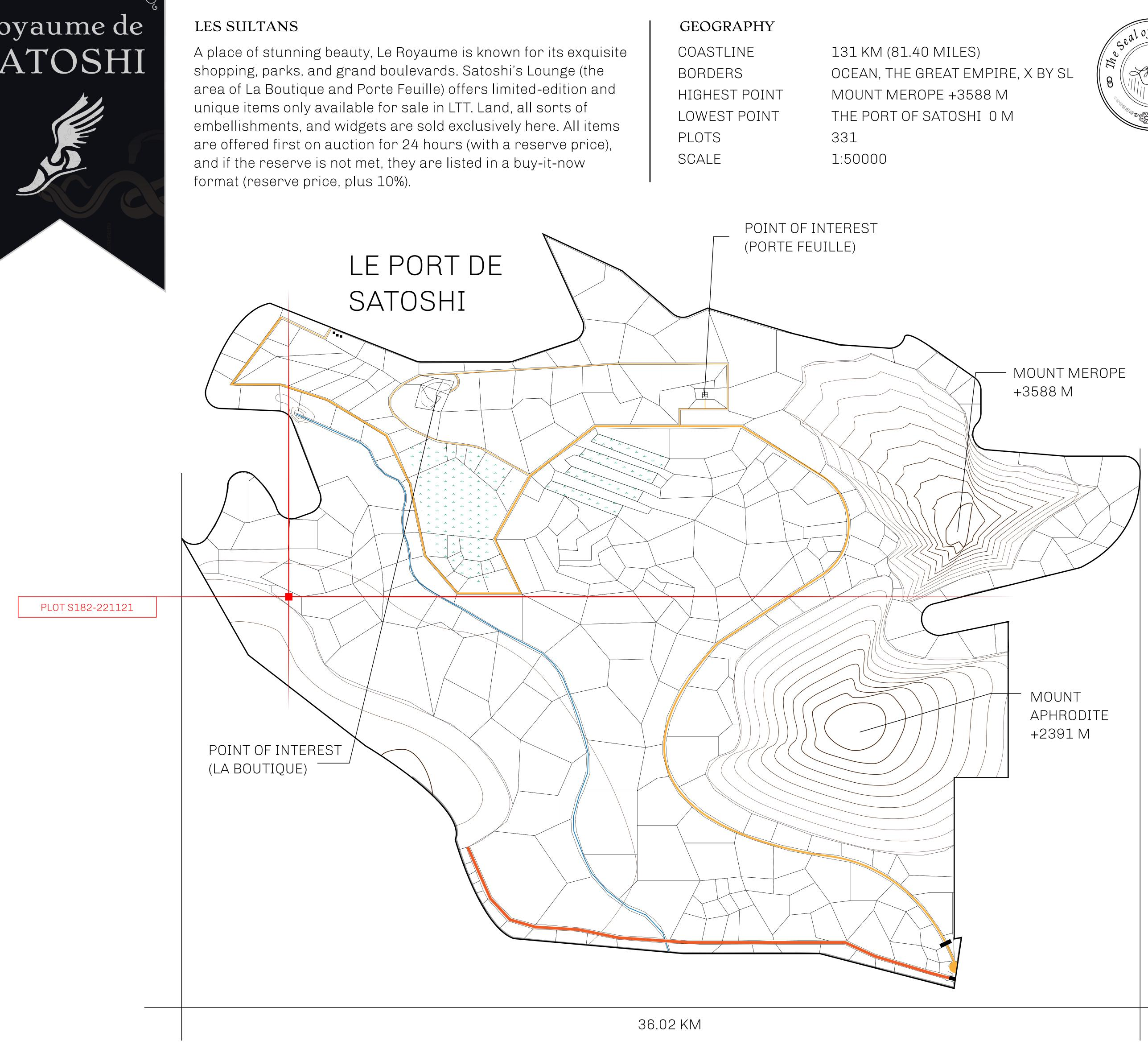
Vault Atoll

Isle of Fund















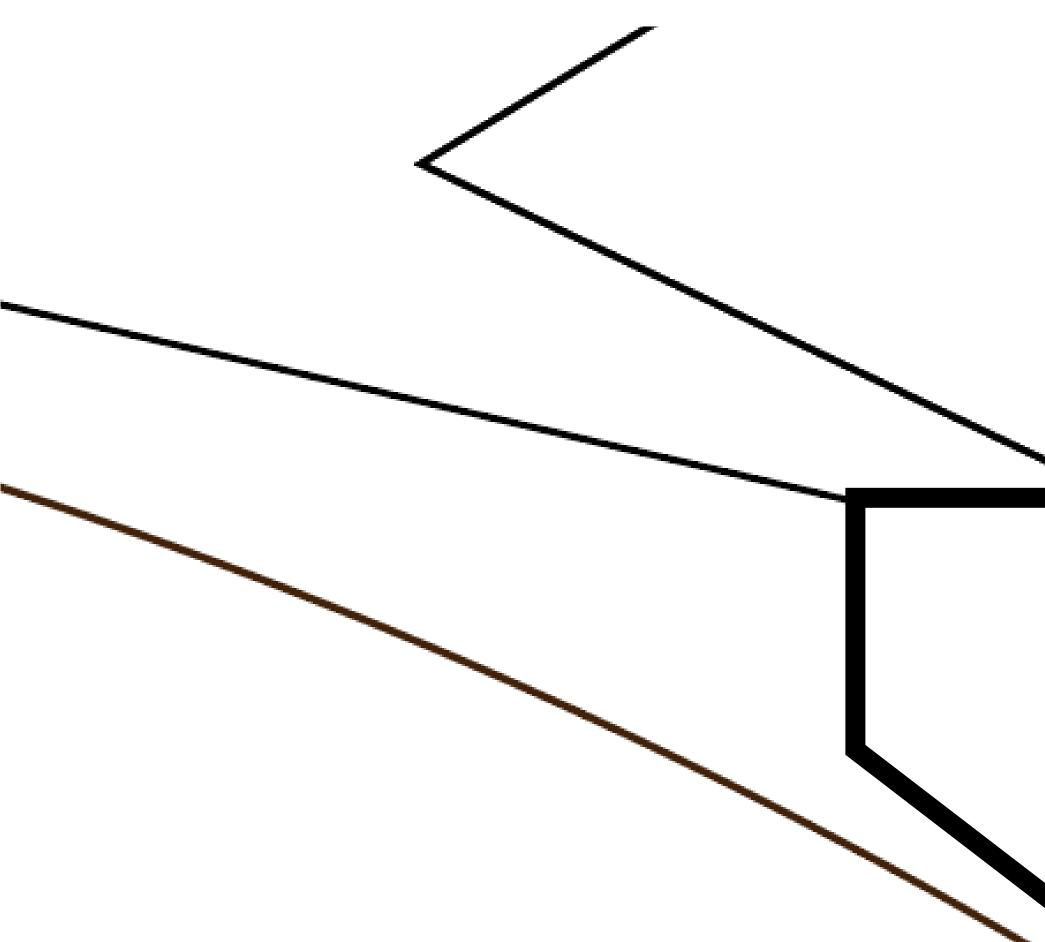
## H.M. LNFT Land Registry

ADMINISTRATIVE AREA

OWNER ENTITLEMENT

**ROYAUME DI** 

Type W-SL: Sł Mint 4 NFT St




y	TITLE NUMBER <b>S182-221121</b>			
hare of 1% of tories	all LTT red	leemed based on nu	mber of NFT	Stories minted;
		PLOT	S183	3

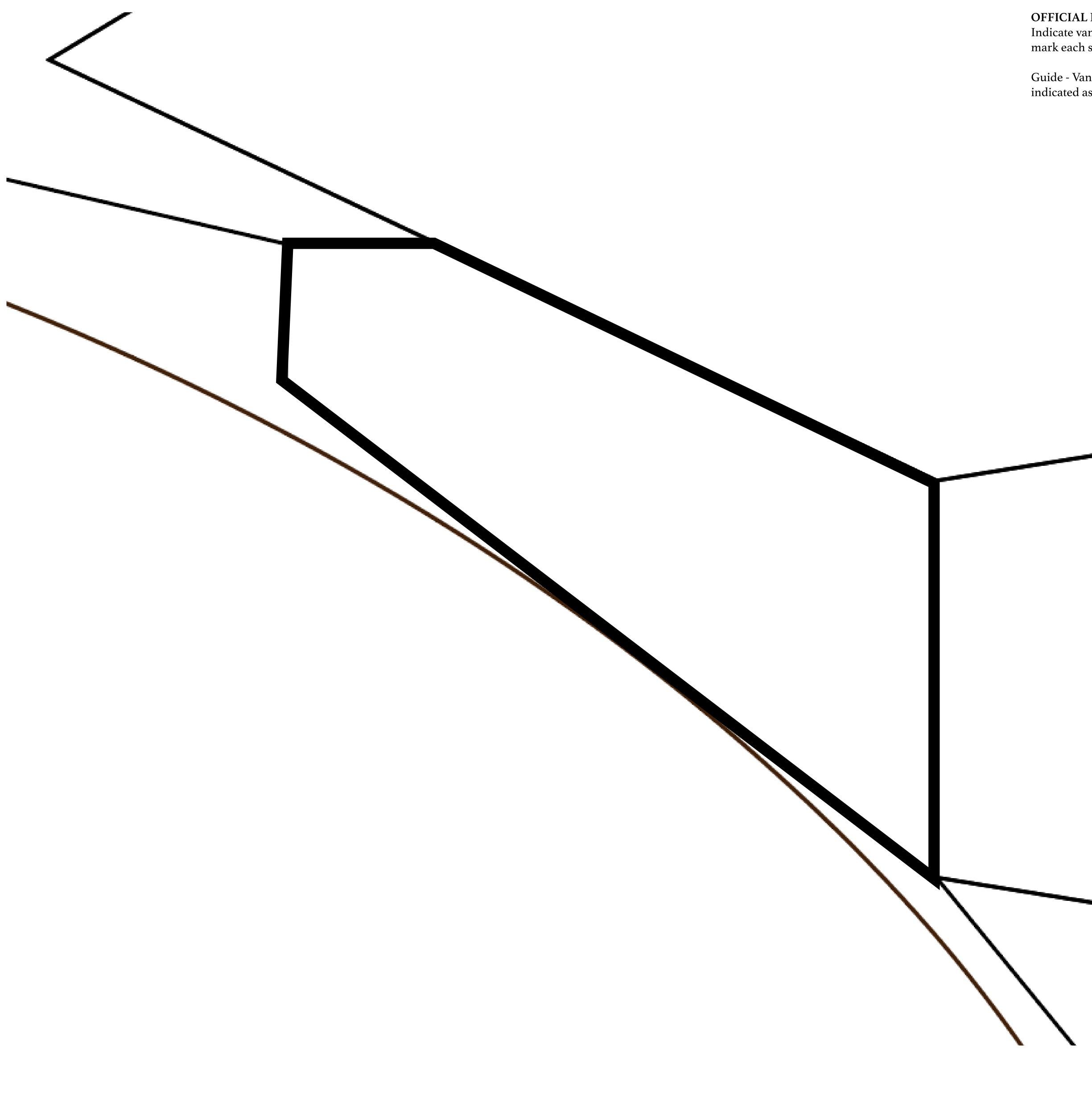
# PLOT S182

BOUNDARY: 3.52 KM



 $\setminus$ 





## **OFFICIAL PERSPECTIVE SHEET FOR FILING**

Indicate vantage point for each drawing. Copy and mark each sheet required prior to filing.

Guide - Vantage point should be indicated as shown in the diagram:

