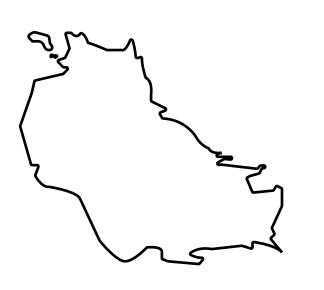
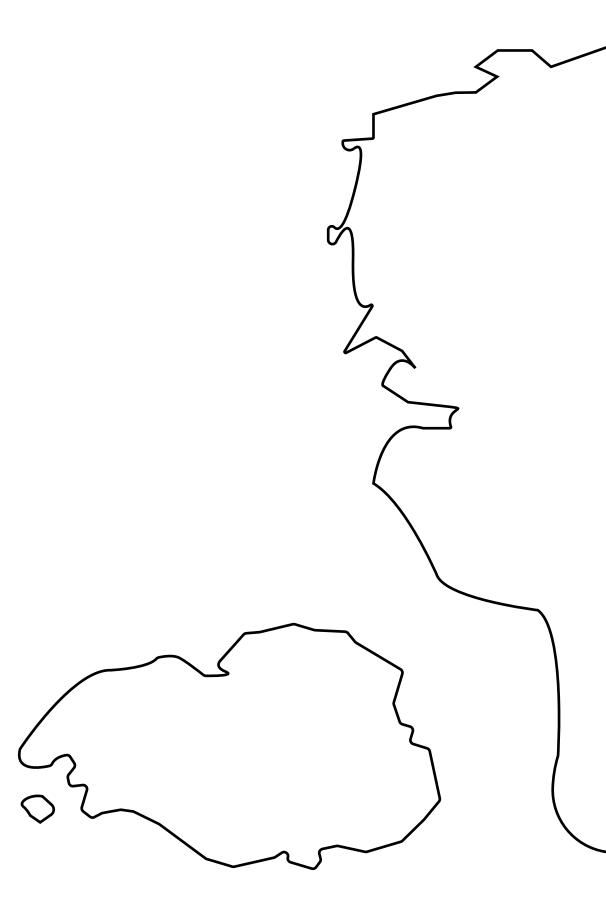
# LOOT NFT WORLD $\bigcirc$



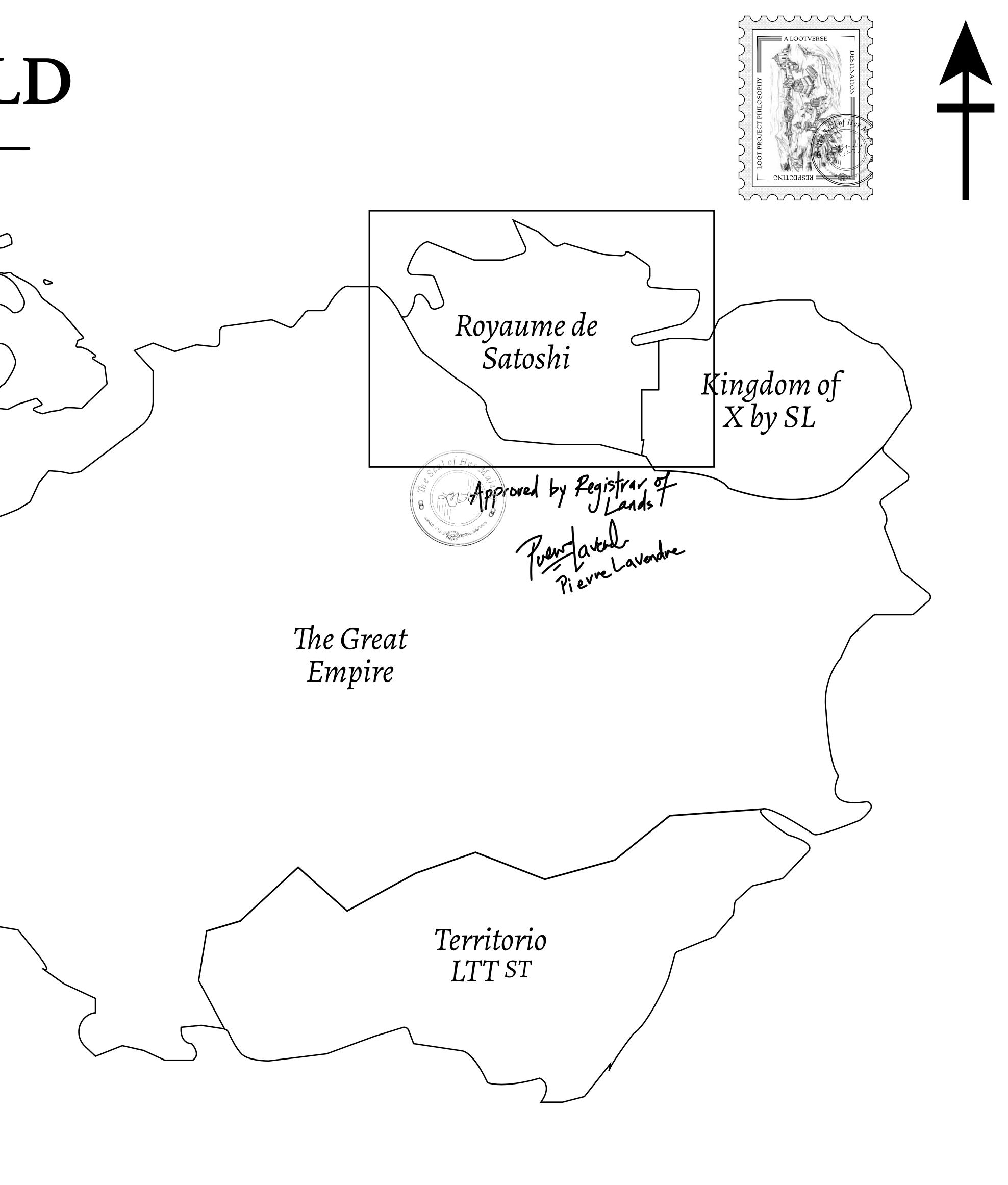
HABN Island

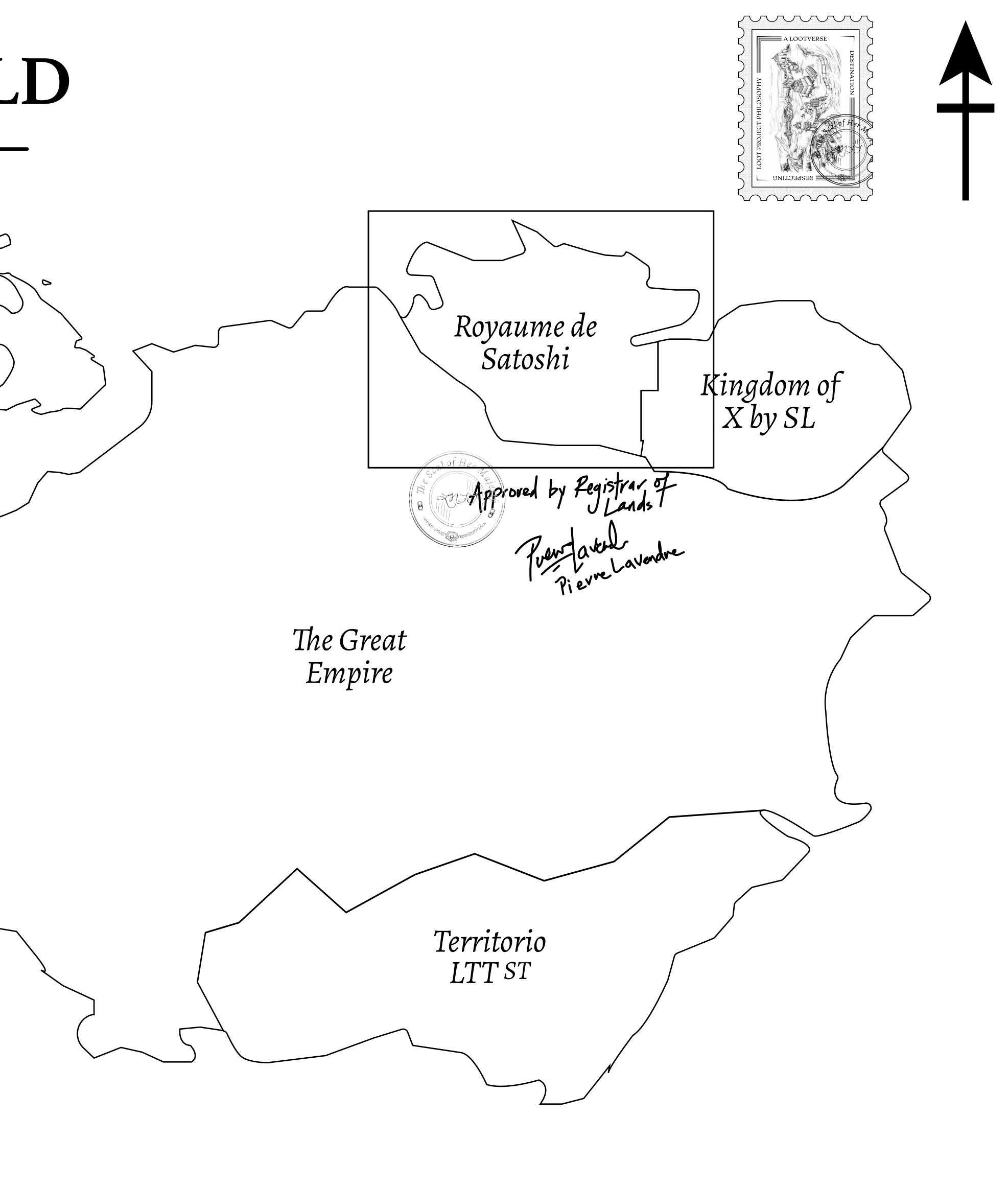


 $\bigcirc$ 

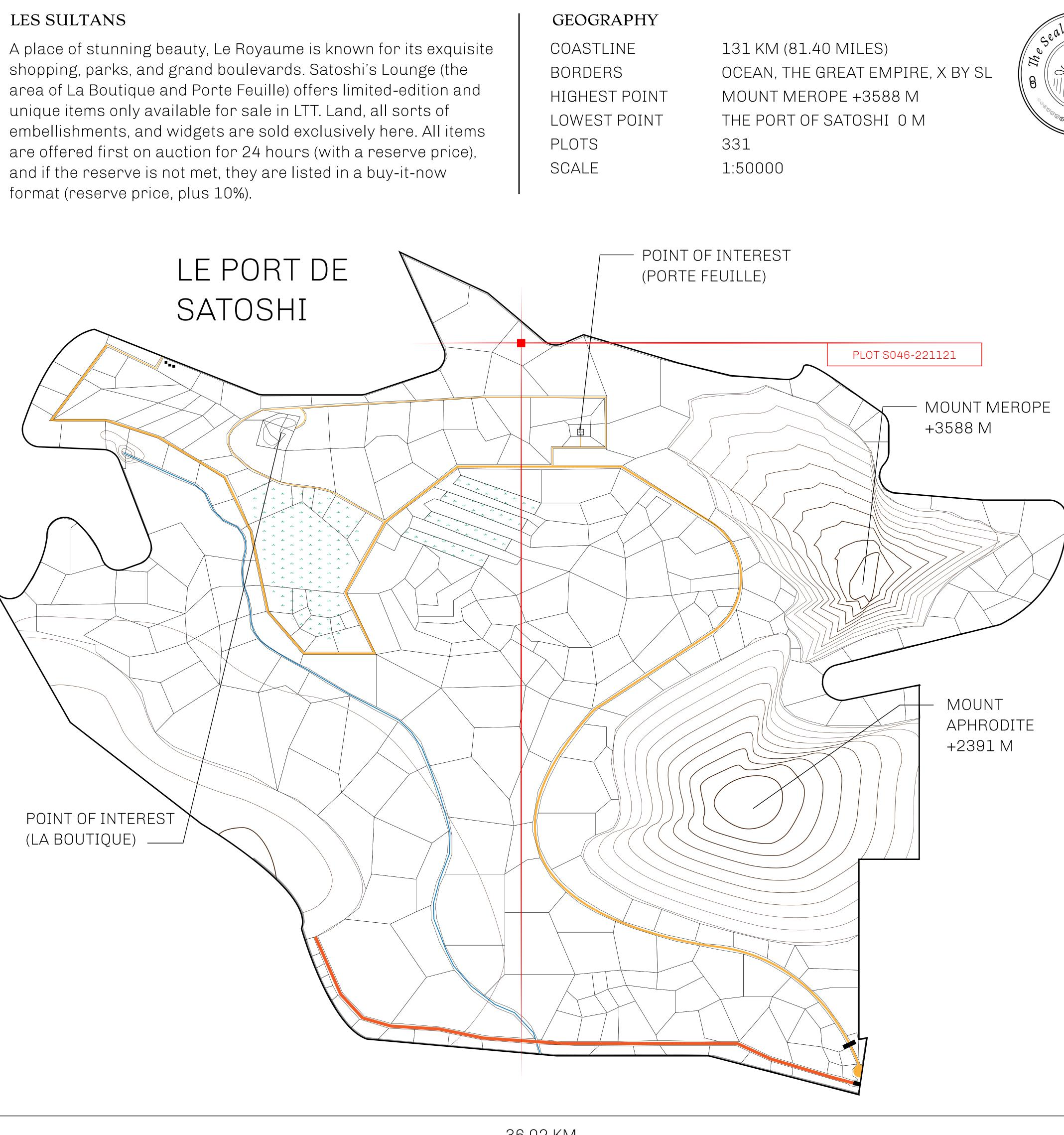
Vault Atoll

Isle of Fund
















# H.M. LNFT Land Registry

ADMINISTRATIVE AREA

OWNER ENTITLEMENT

**ROYAUME DE** 


Type W-SL: Share of 1% of all LTT redeemed based on number of NFT Stories minted; **Mint 4 NFT Stories** 

y	TITLE NUMBER			
	S046-221121			
E SATOSHI	ISSUED	22 November 2021	Jo.	SCALE 1/50000
				Seal of ther in

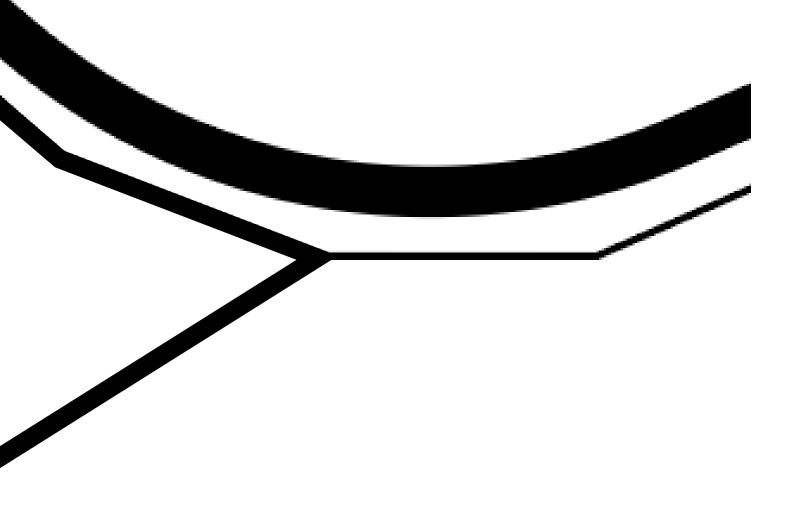
## PLOT S046 BOUNDARY: 5.08 KM

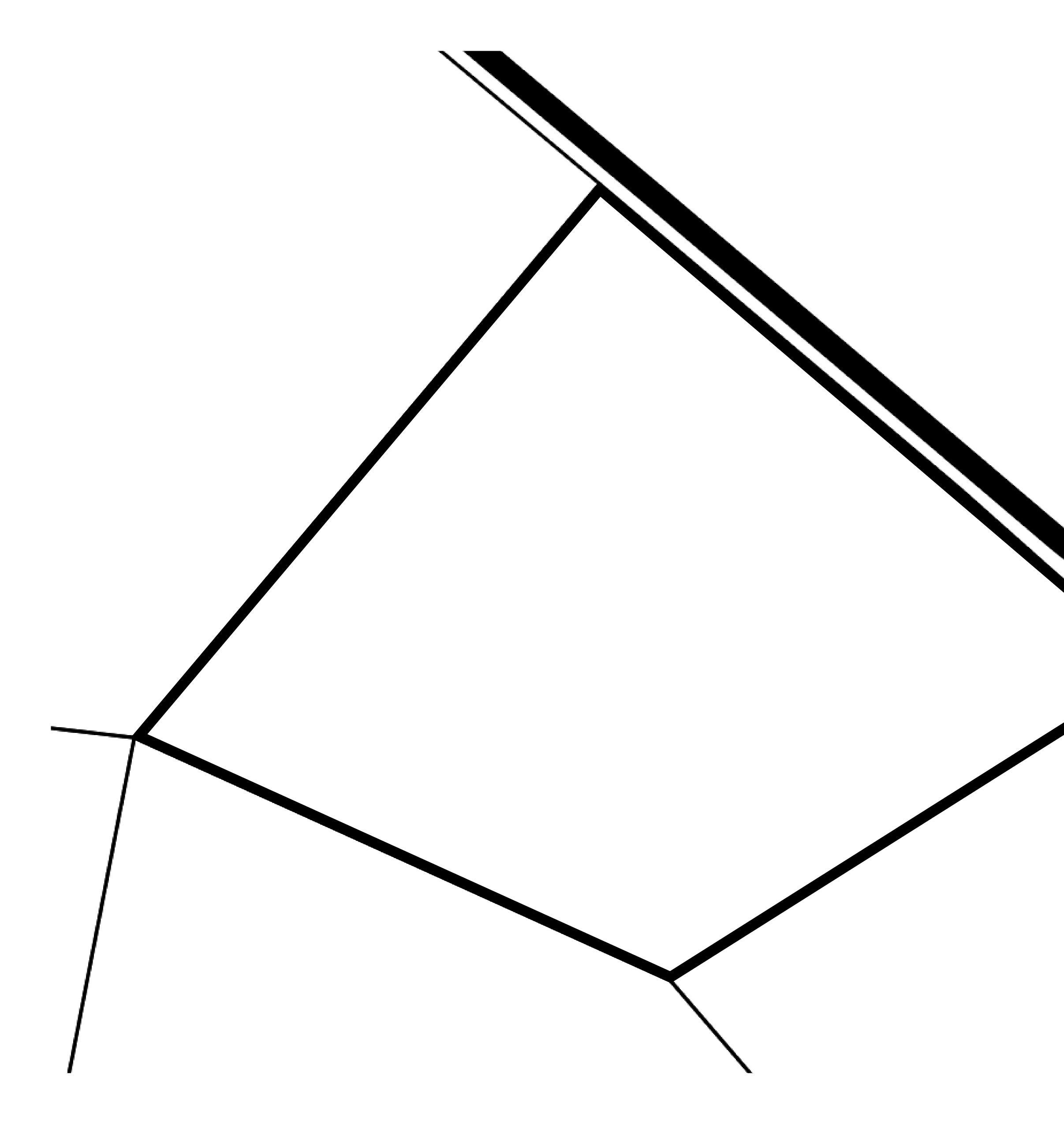


ANJY



# OCEAN





### **OFFICIAL PERSPECTIVE SHEET FOR FILING**

Indicate vantage point for each drawing. Copy and mark each sheet required prior to filing.

Guide - Vantage point should be indicated as shown in the diagram:

