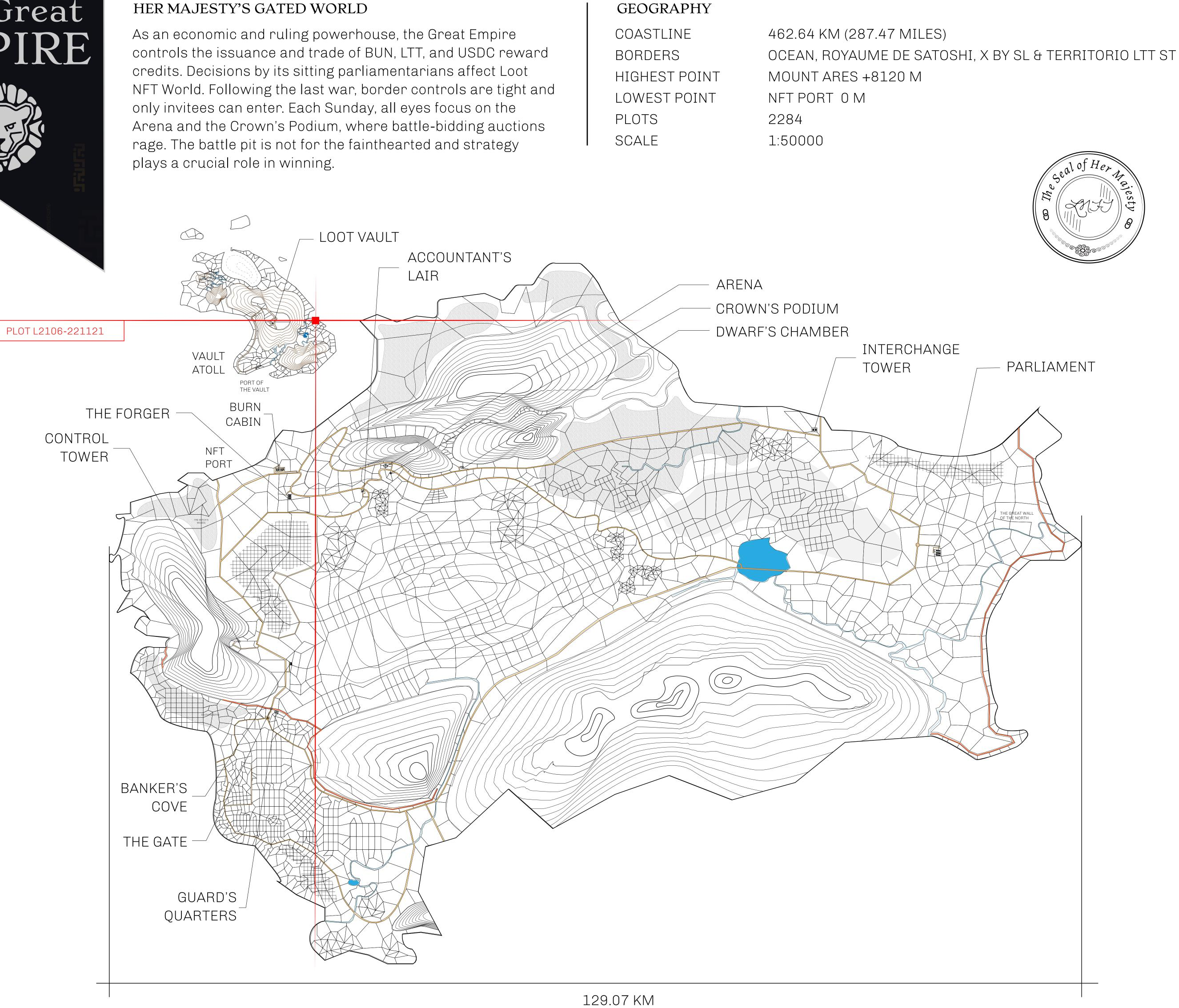
# LOOT NFT WORLD

 $\int$ 















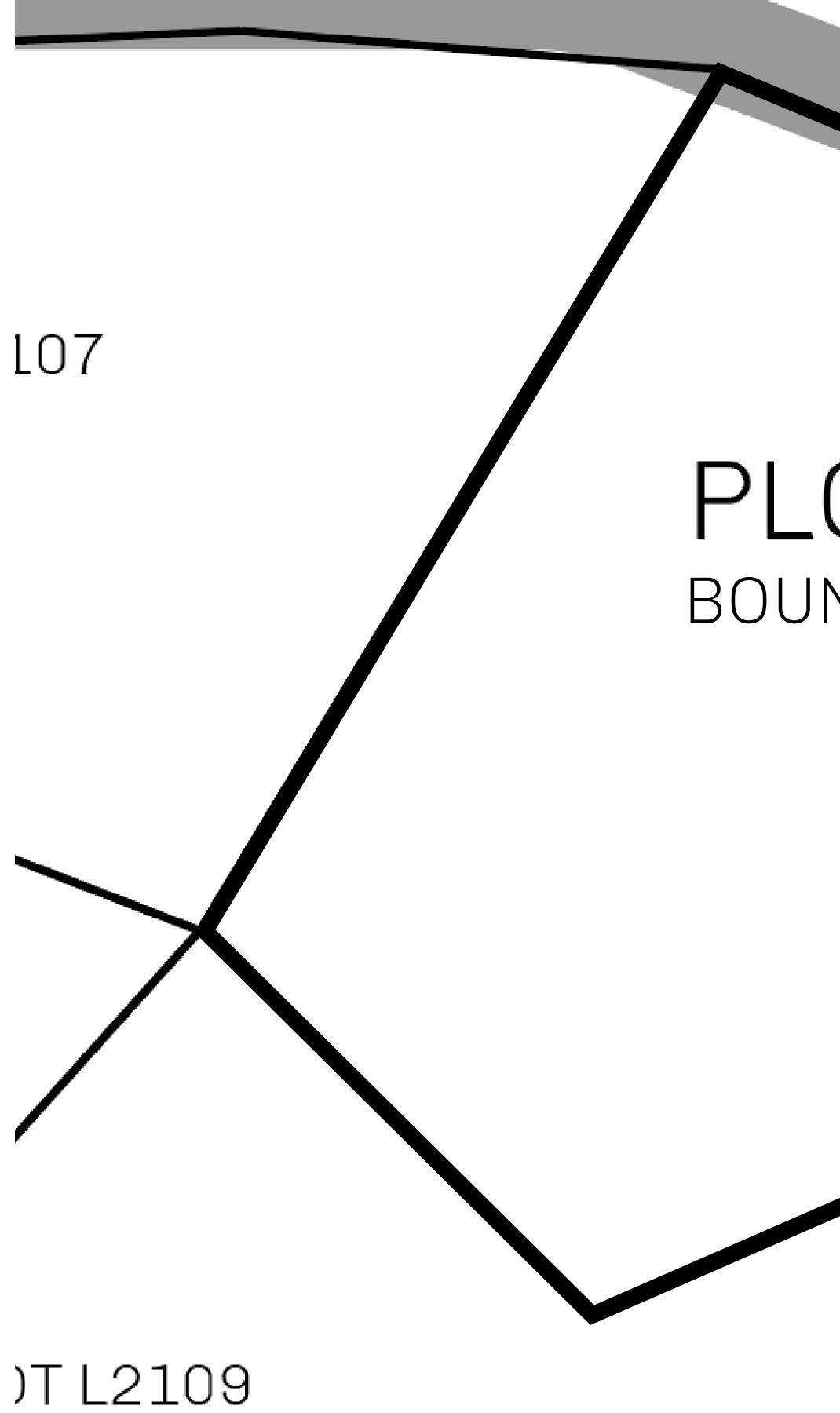
#### H.M. LNFT Land Registry

ADMINISTRATIVE AREA

OWNER ENTITLEMENT

**THE GREAT** 

Type W-GE: Share of 0.3% of all BUN sales based on number of NFT Stories minted ( (rewarded in Credits); Mint 4 NFT Stories




	TITLE NUMBER L2106-221121			
y				
<b>EMPIRE</b>	ISSUED	22 November 2021	Jo.	SCALE 1/50000
bara of 0.20/ of all DUN cales based on number of NET Staries minted				

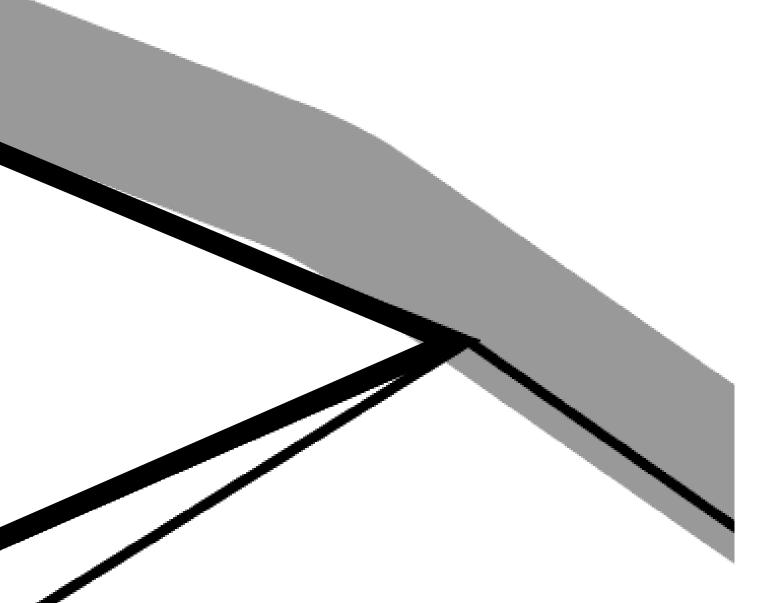
## PLOT L2106 BOUNDARY: 2.52 KM

## PLOT L2102




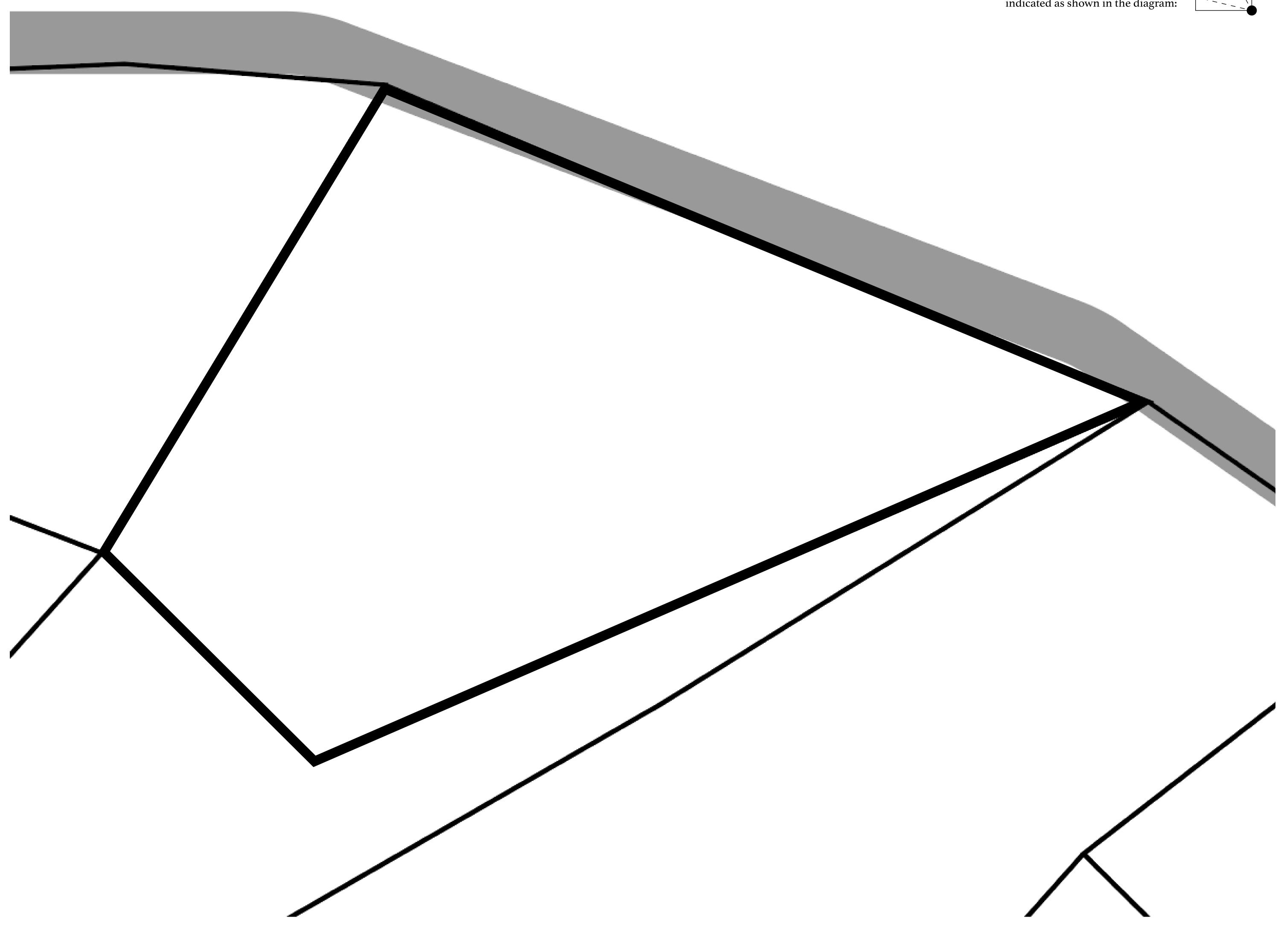


### OCEAN









**OFFICIAL PERSPECTIVE SHEET FOR FILING** 

Indicate vantage point for each drawing. Copy and mark each sheet required prior to filing.

Guide - Vantage point should be indicated as shown in the diagram:

