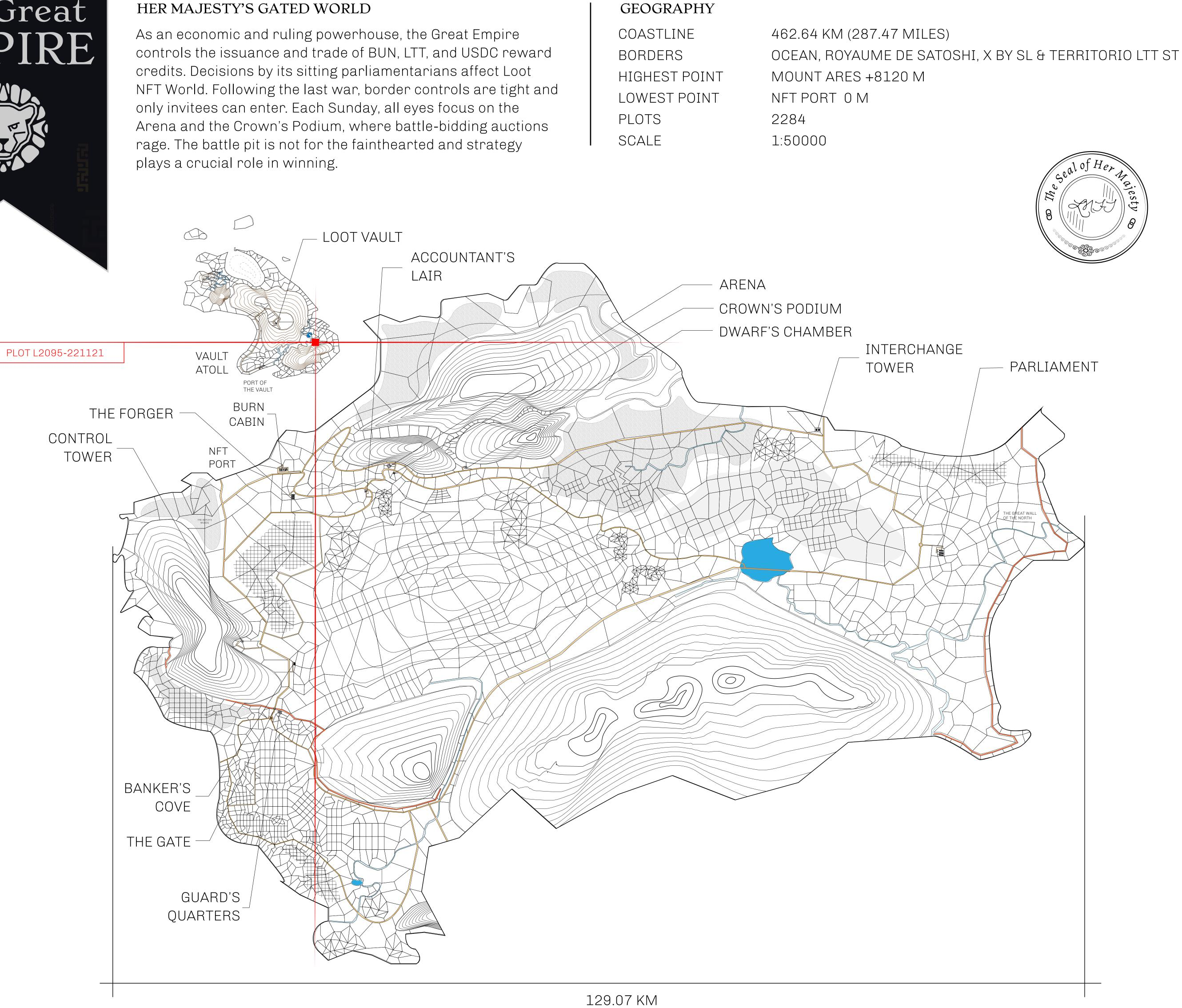
LOOT NFT WORLD

 \int















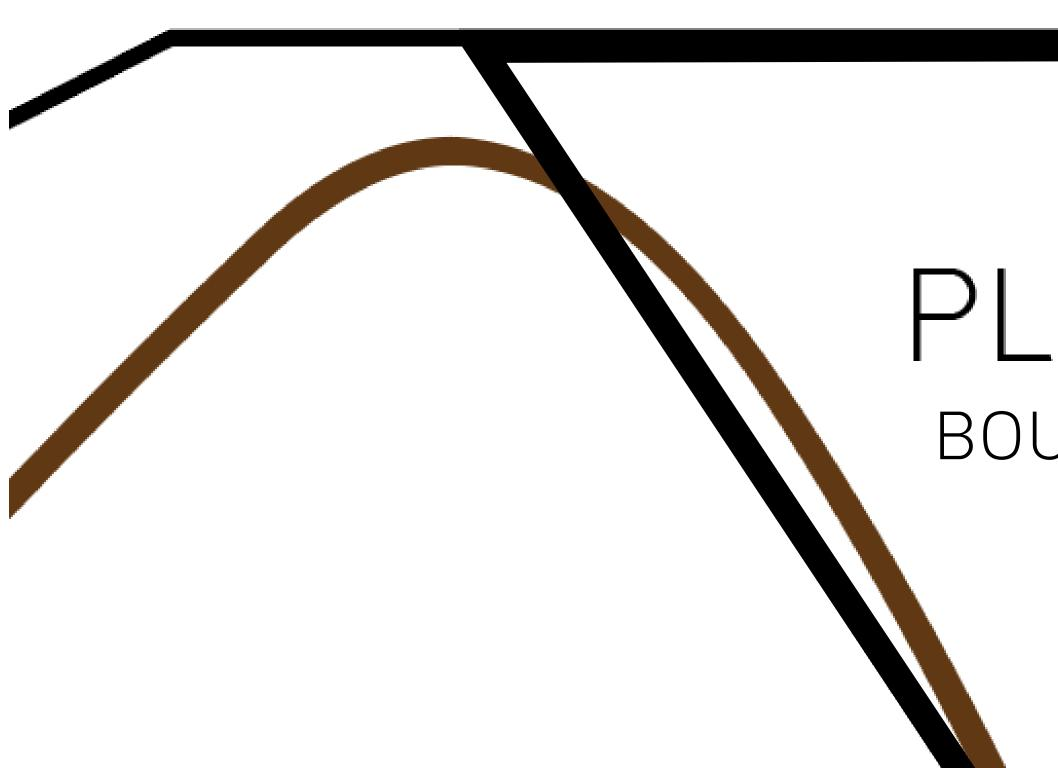
H.M. LNFT Land Registry

ADMINISTRATIVE AREA


OWNER ENTITLEMENT

THE GREAT

Type W-GE: Share of 0.3% of all BUN sales based on number of NFT Stories minted (rewarded in Credits); Mint 4 NFT Stories





MOUNT SOTERIA +1890 M




y	TITLE NUMBER L2095-221121			
have of 0 20/		alas hasad an numb		

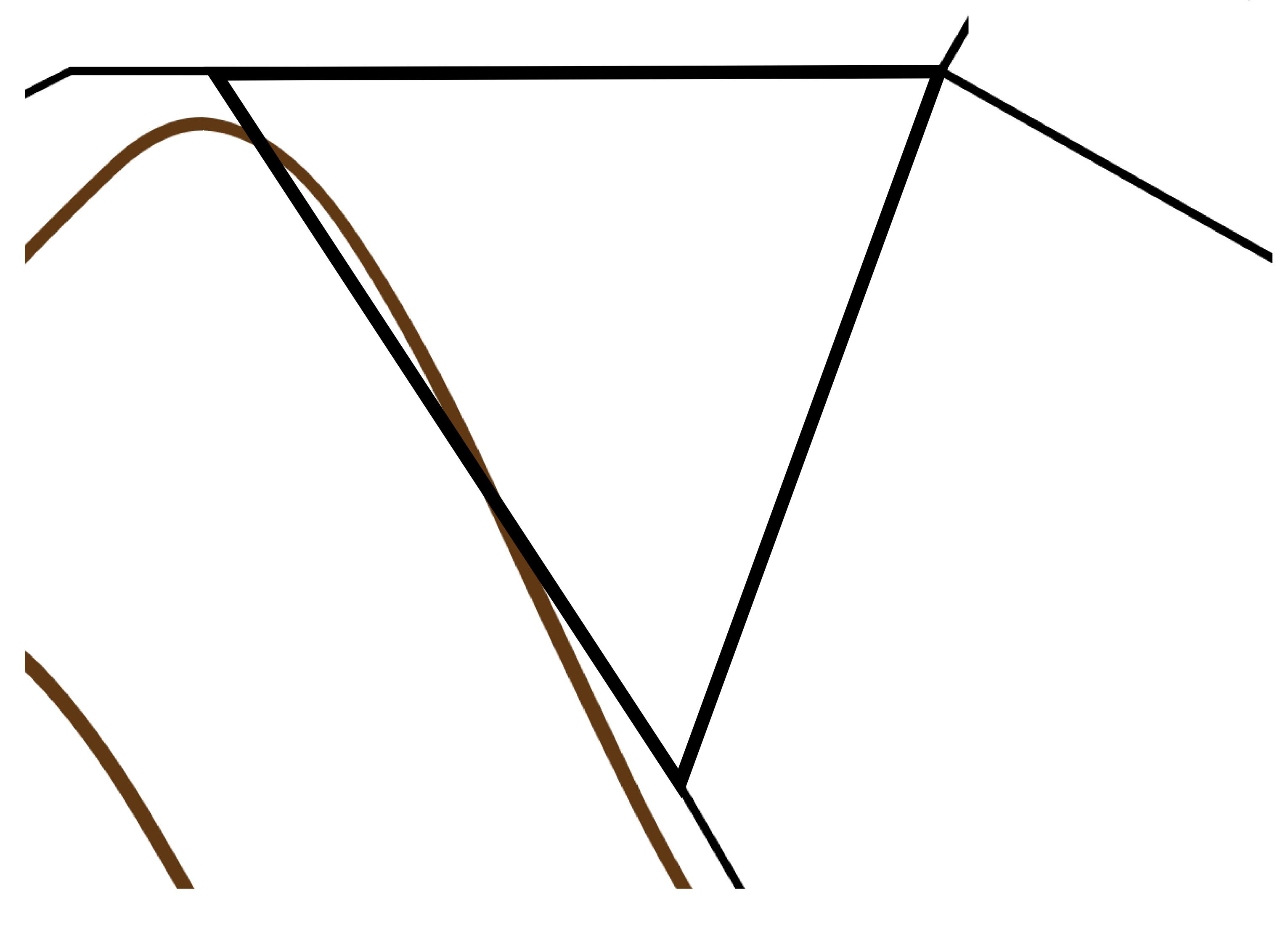
PLOT L2095 BOUNDARY: 1.18 KM







PLOT L2094



OFFICIAL PERSPECTIVE SHEET FOR FILING

Indicate vantage point for each drawing. Copy and mark each sheet required prior to filing.

Guide - Vantage point should be indicated as shown in the diagram:

