LOOT NFT WORLD

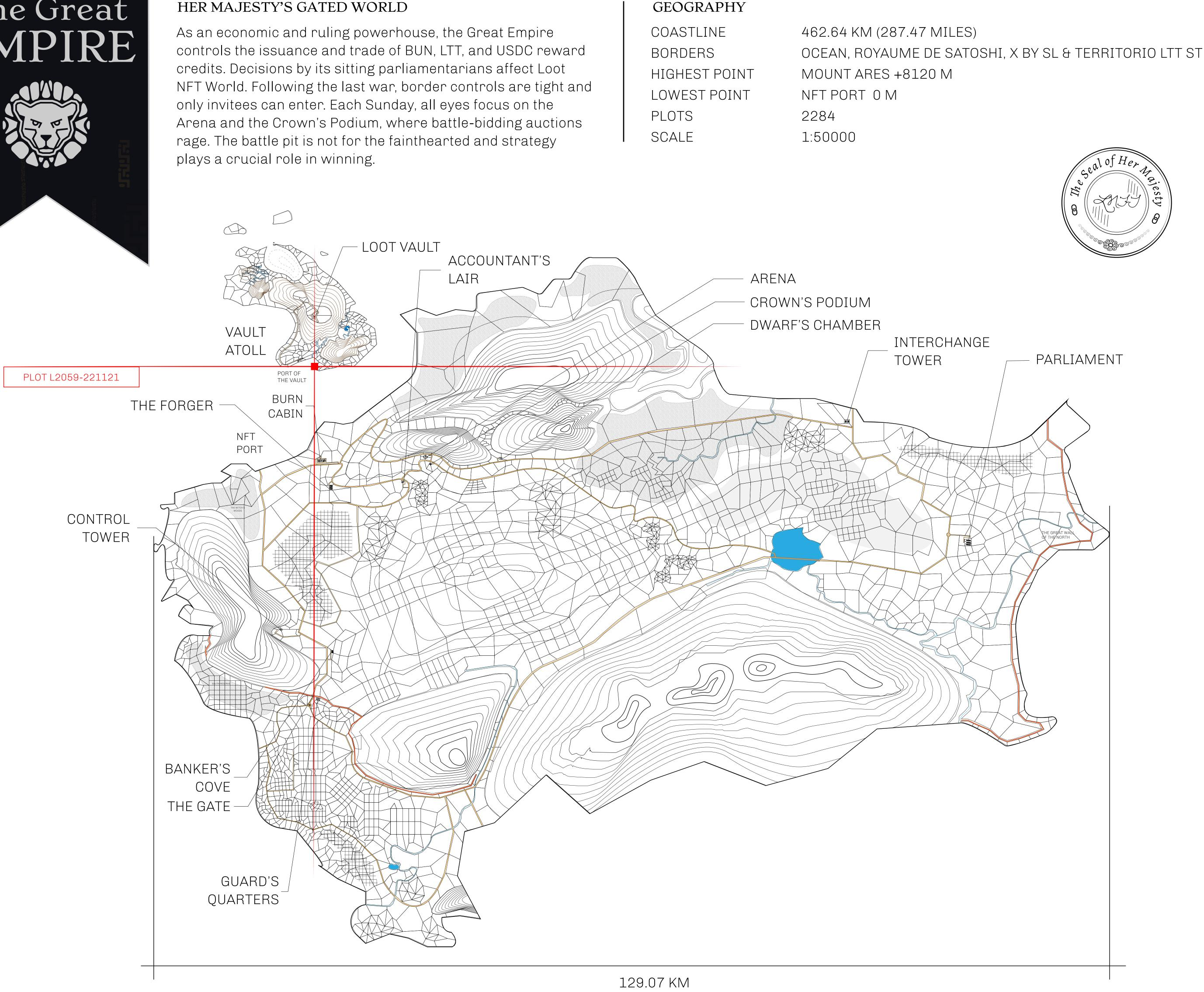
 \int








HER MAJESTY'S GATED WORLD









H.M. LNFT Land Registry

ADMINISTRATIVE AREA

OWNER ENTITLEMENT


PLOT L2058

OCEAN

| l Registry | TITLE NUMBER | | | |
|---|--------------|------------------|-----|---------------|
| | L2059-221121 | | | |
| THE GREAT EMPIRE | ISSUED | 22 November 2021 | Jo. | SCALE 1/50000 |
| Type W-GE: Share of 0.3% of all BUN sales based on number of NFT Stories minted (rewarded in Credits); Mint 4 NFT Stories | | | | |

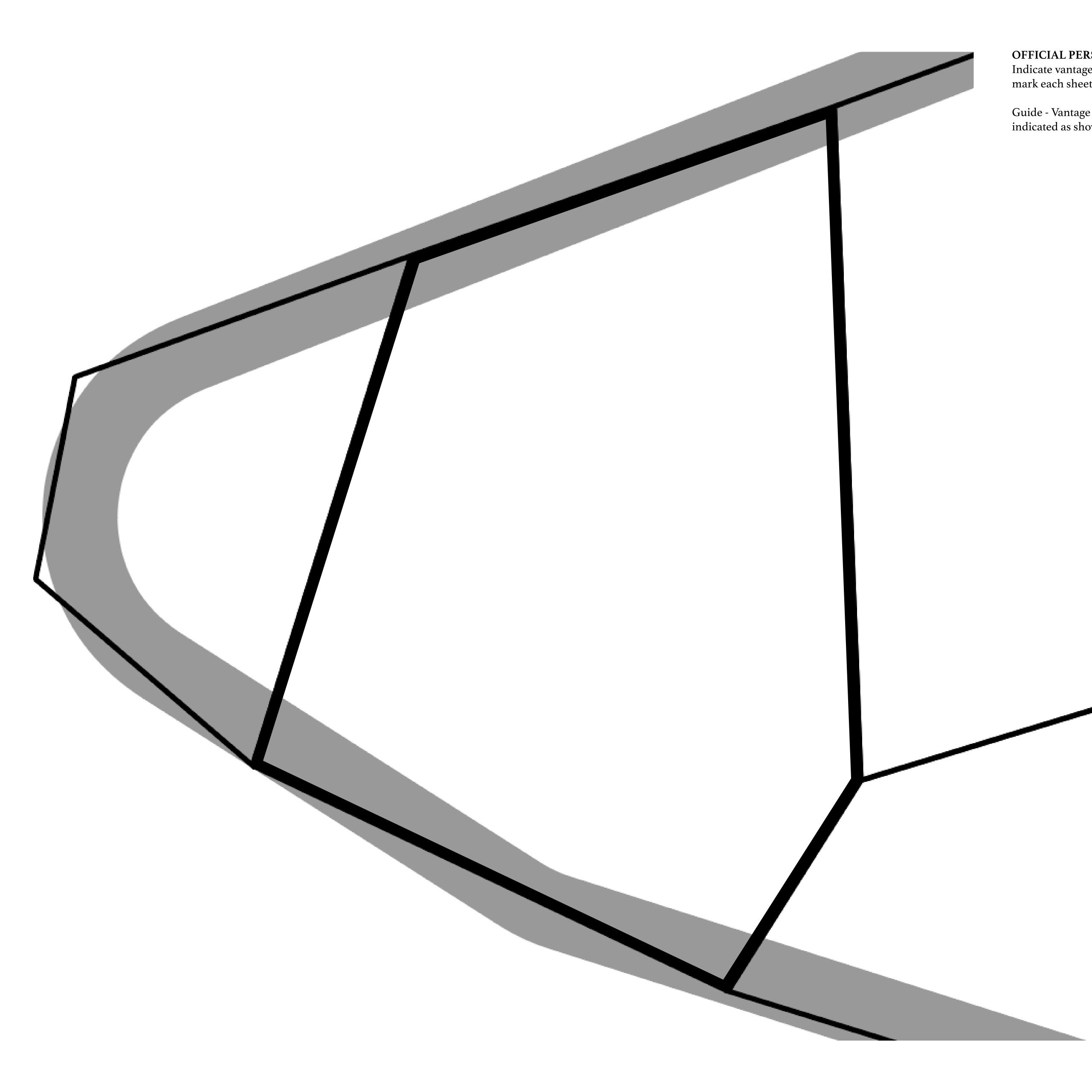
PLOT L2059 BOUNDARY: 1.98 KM





PLOT L2060

PLOT L2062



OFFICIAL PERSPECTIVE SHEET FOR FILING

Indicate vantage point for each drawing. Copy and mark each sheet required prior to filing.

Guide - Vantage point should be indicated as shown in the diagram:

