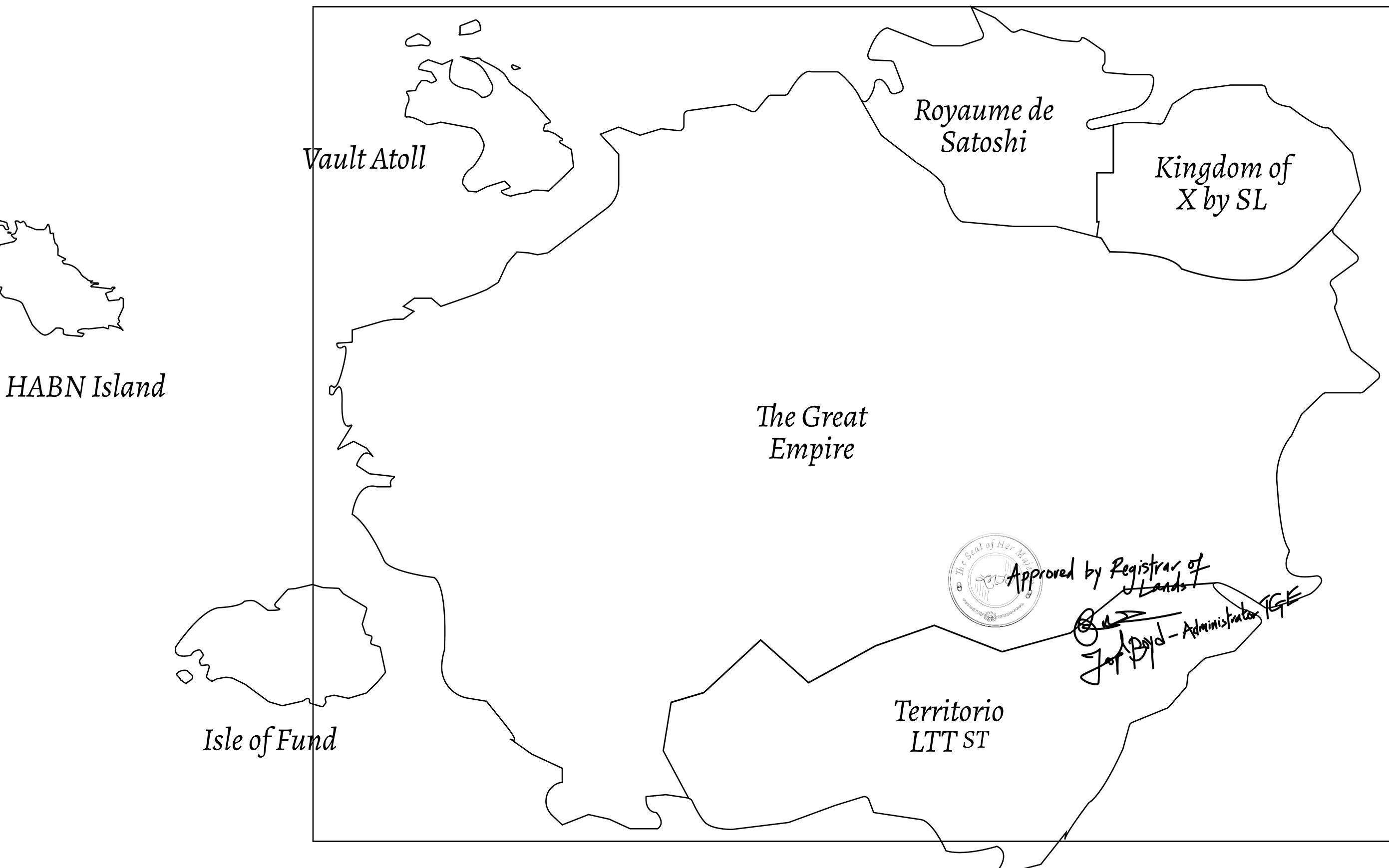
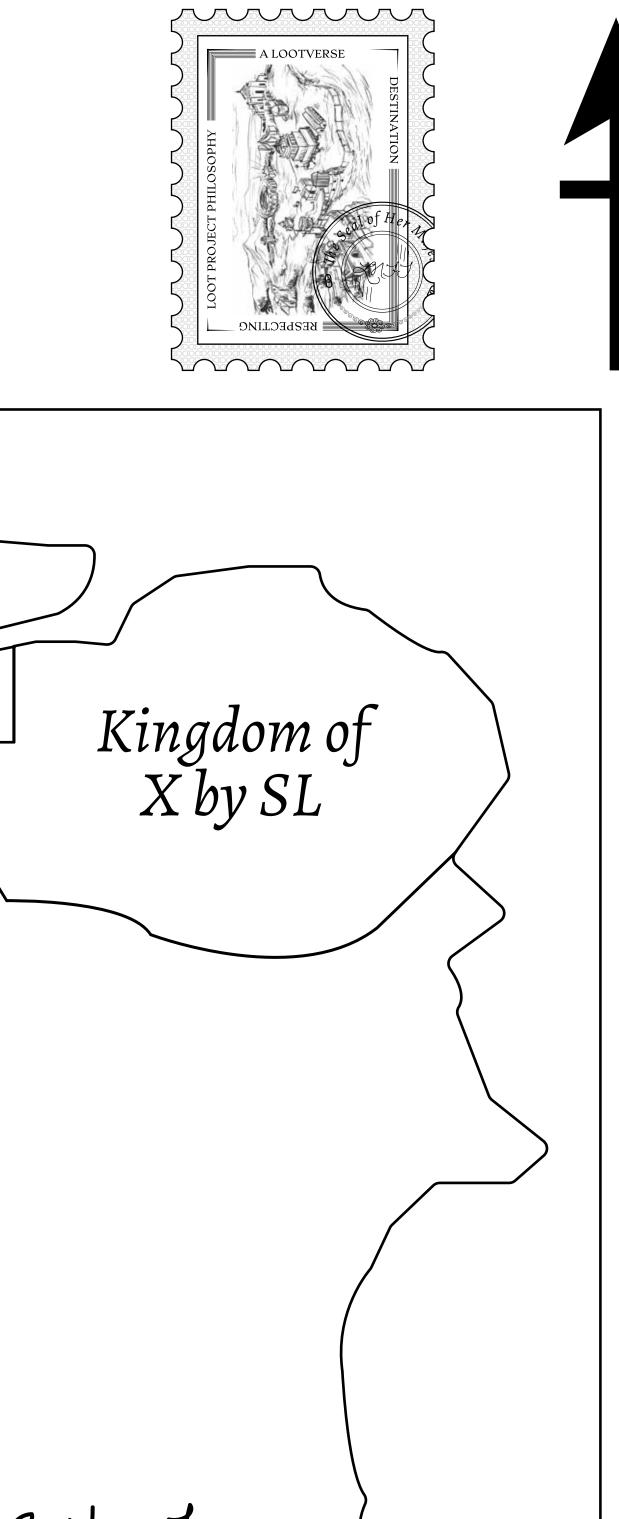
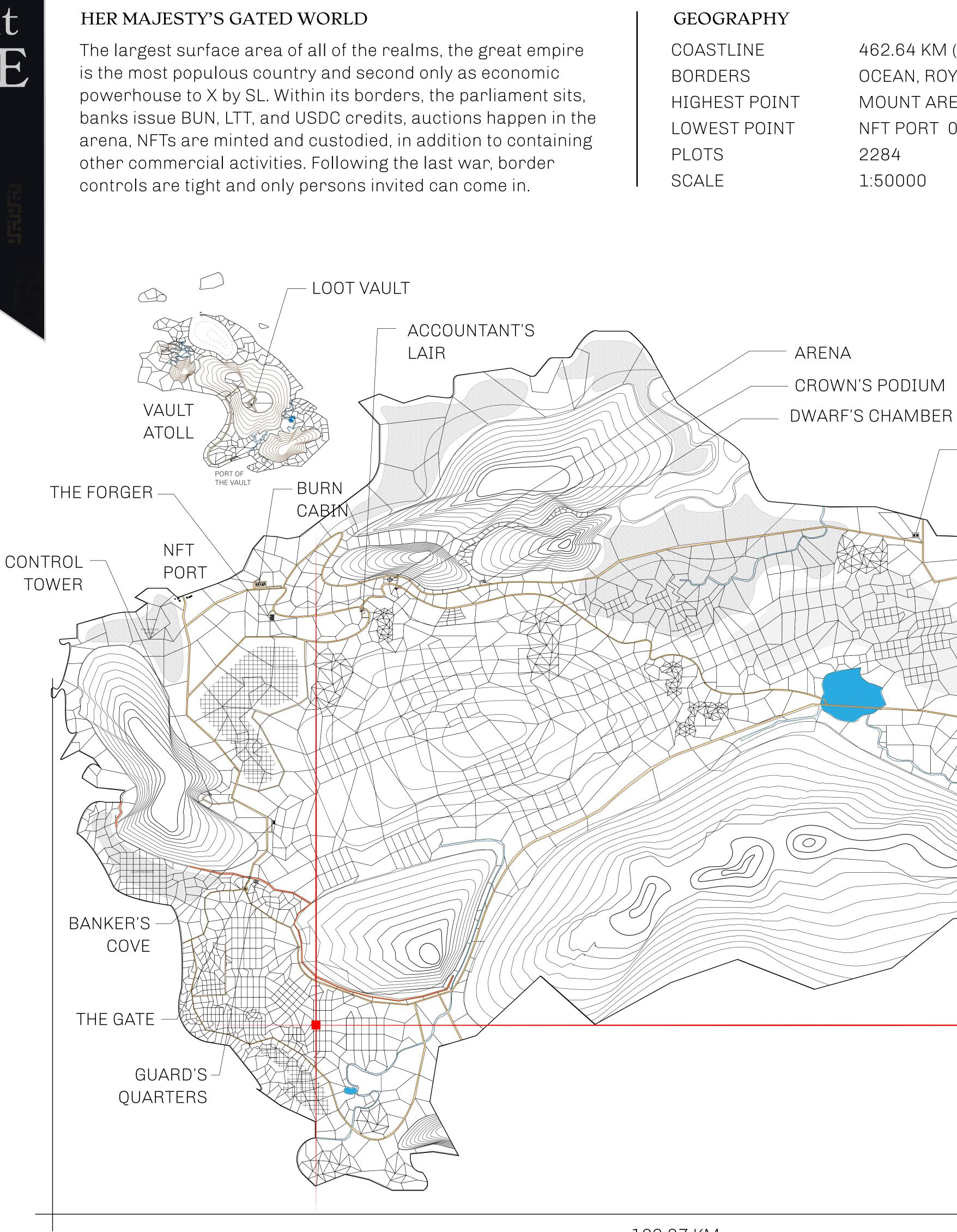
# LOOT NFT WORLD

 $\int$ 







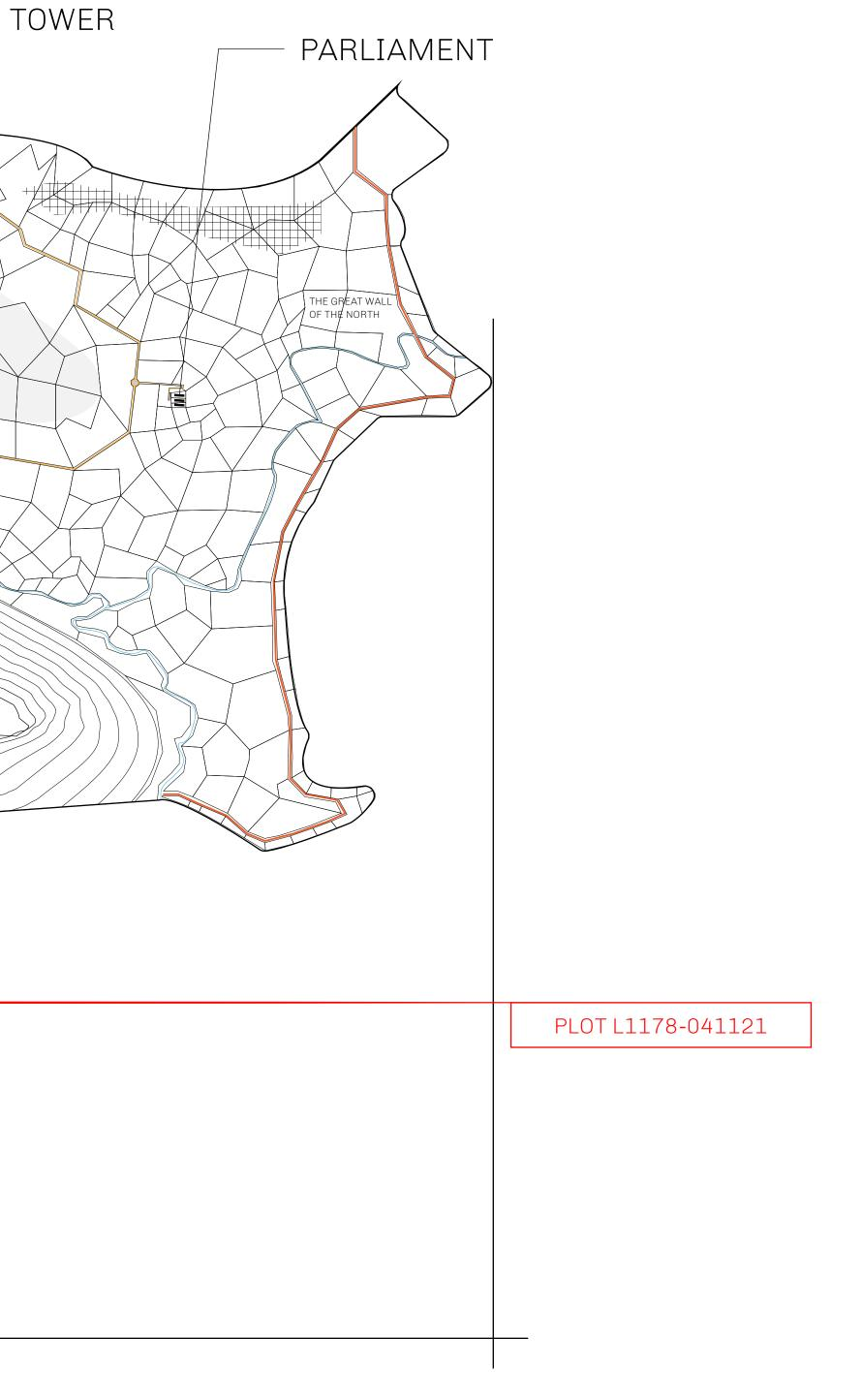


## 462.64 KM (287.47 MILES) OCEAN, ROYAUME DE SATOSHI, X BY SL & TERRITORIO LTT ST MOUNT ARES +8120 M NFT PORT 0 M 1:50000





### INTERCHANGE





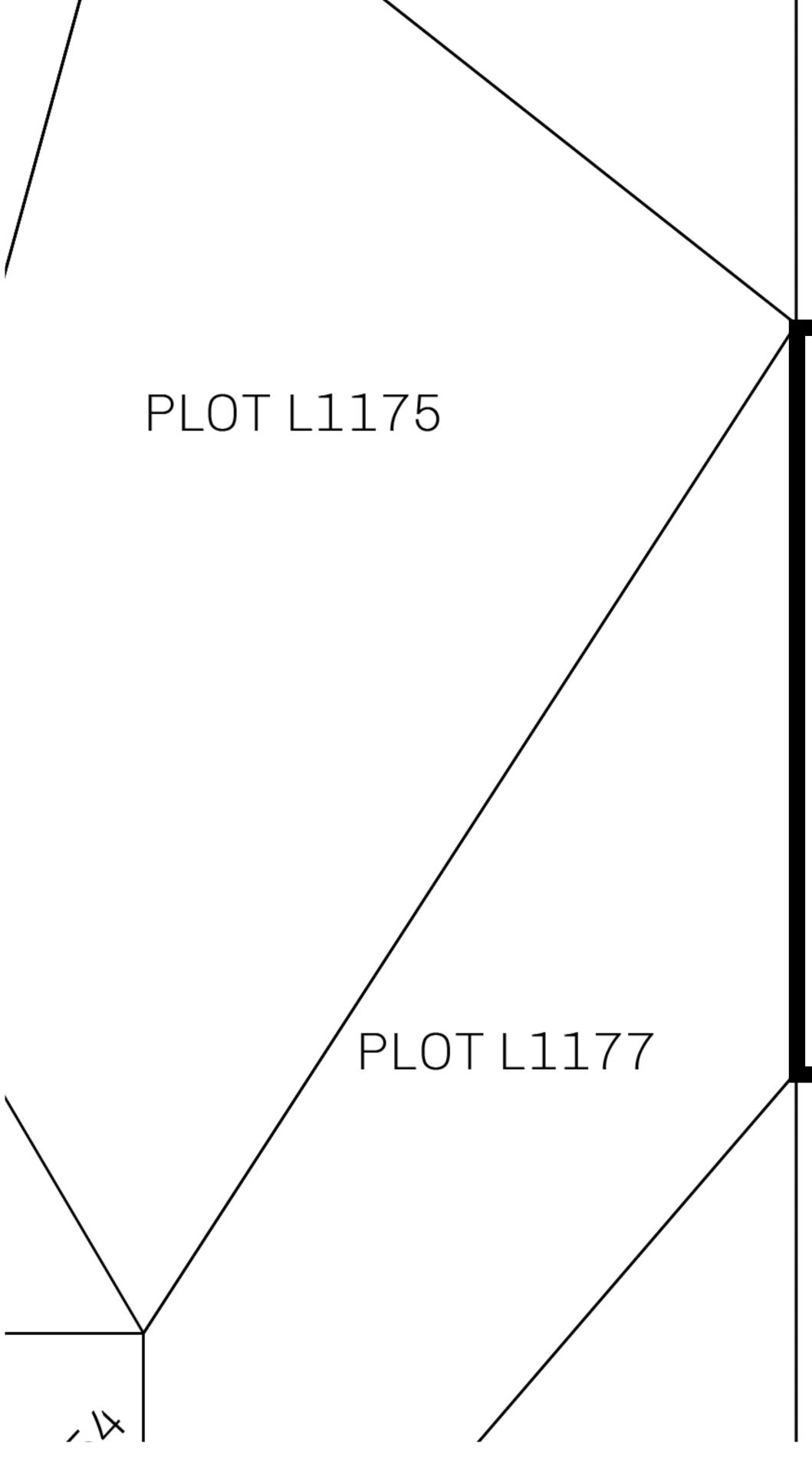
# H.M. LNFT Land Registry

ADMINISTRATIVE AREA

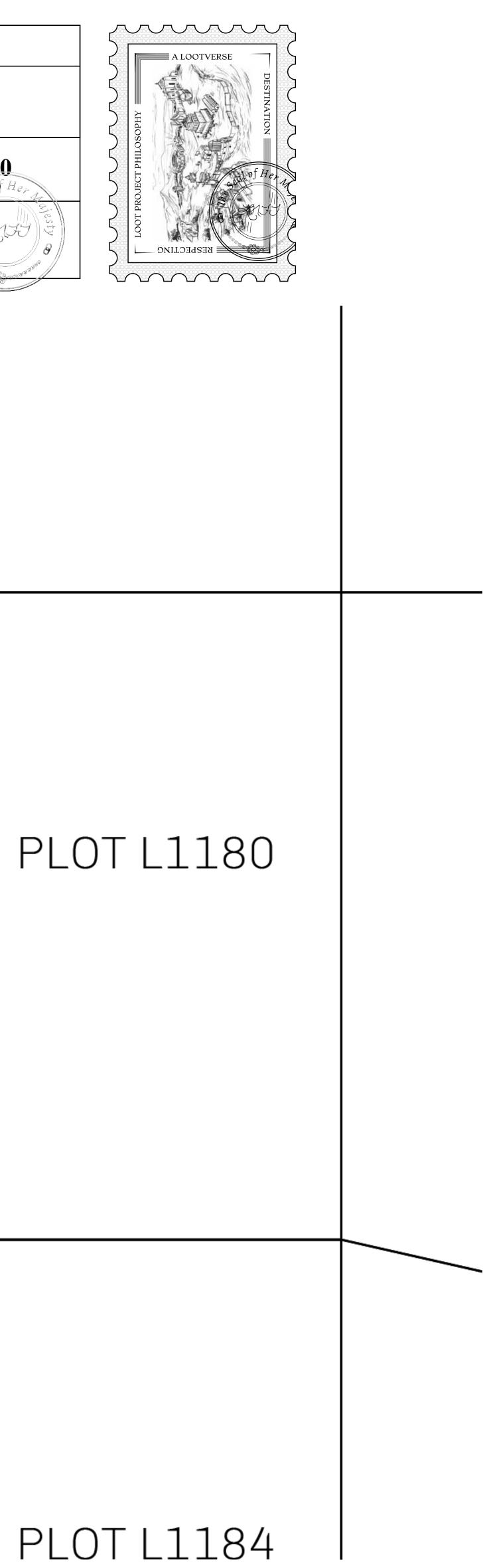
OWNER ENTITLEMENT

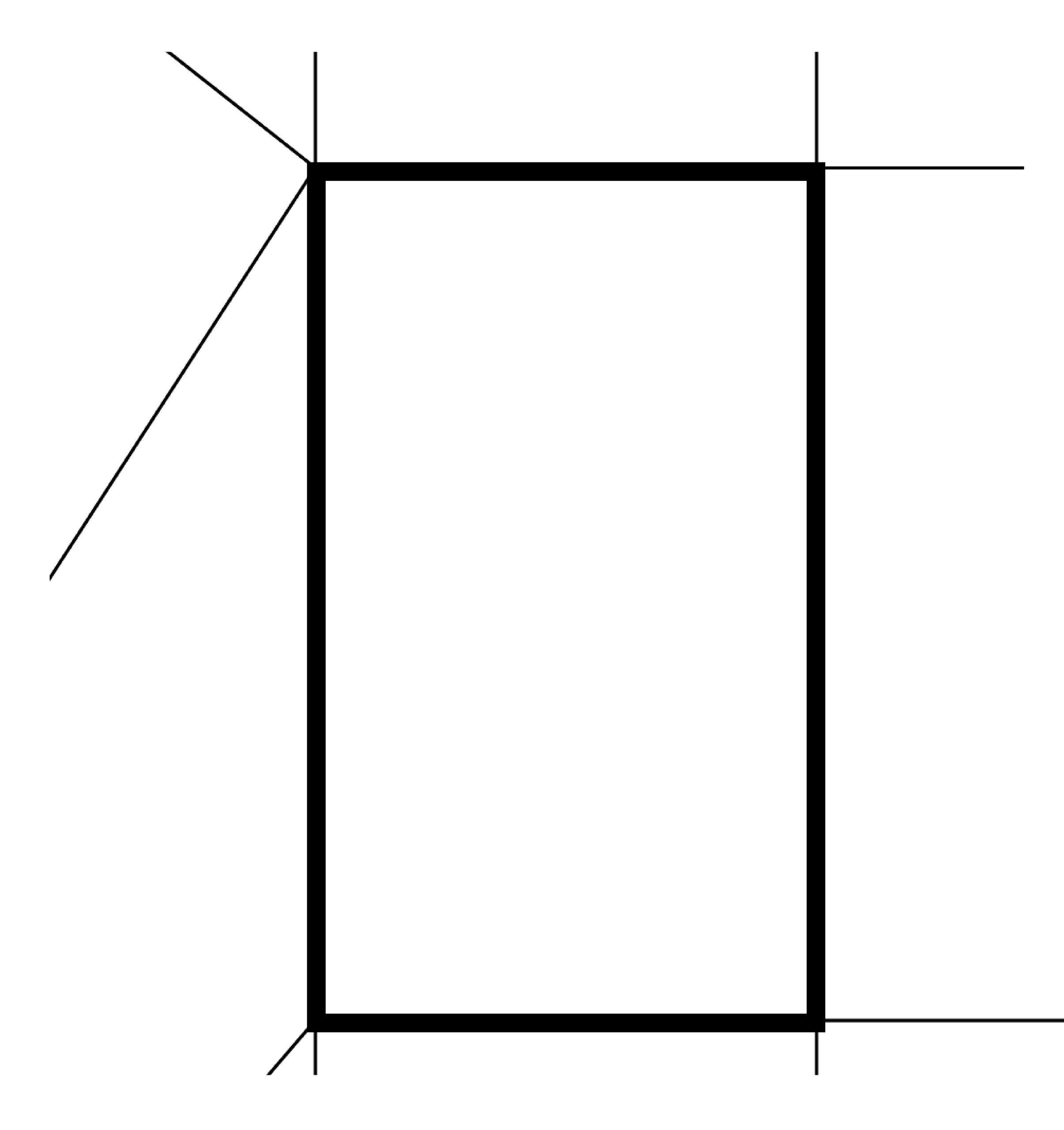
**THE GREAT** 

**Type W-GE: Sl** (rewarded in C



	TITLE NUMBER L1178-041021					
y						
EMPIRE	ISSUED	04 Octob	er 2021 <b>b.</b>		SCALE 1/5000	
Share of 0.3% Credits); Mint			d on numb	oer of NFT S	tories minte	C C C C C C C C C C C C C C C C C C C
PLOT   BOUNDARY		3	PL	LOT L1	.179	
PLOT	L1182	2	PL	LOT L1	.183	





#### **OFFICIAL PERSPECTIVE SHEET FOR FILING**

Indicate vantage point for each drawing. Copy and mark each sheet required prior to filing.

Guide - Vantage point should be indicated as shown in the diagram:

