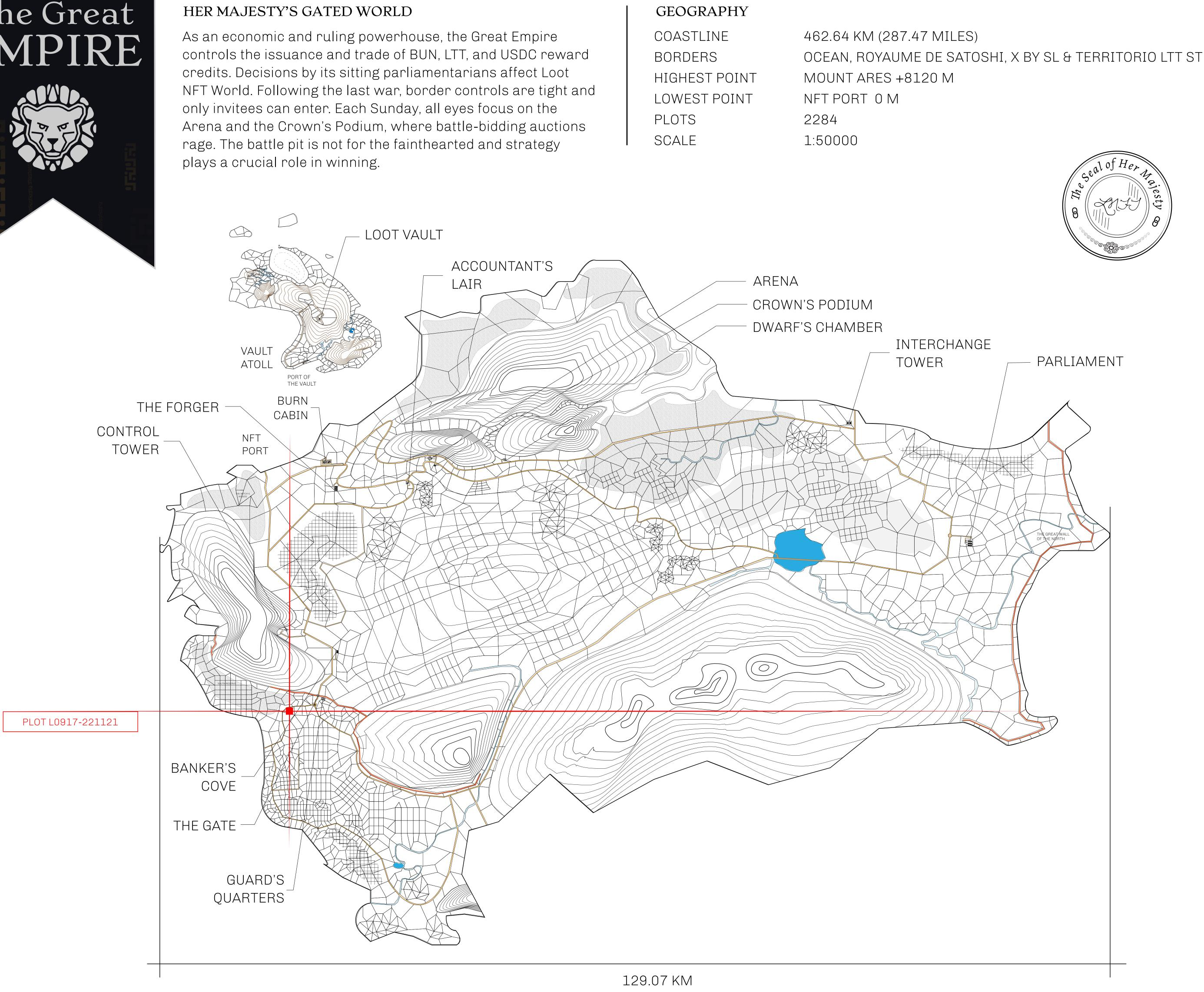
LOOT NFT WORLD

 \int















H.M. LNFT Land Registry

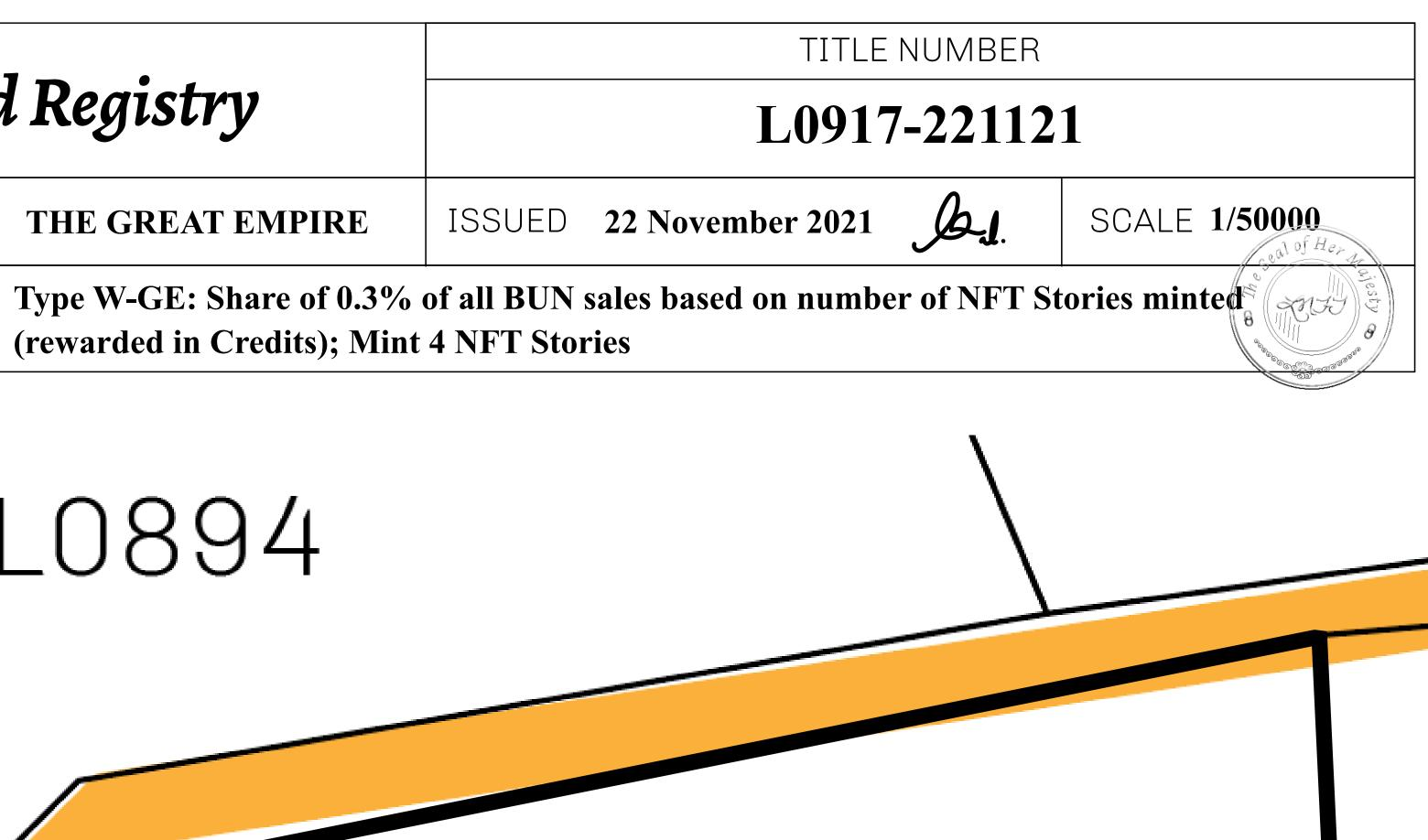
ADMINISTRATIVE AREA

OWNER ENTITLEMENT


THE GREAT EMPIRE

PLOTL0894

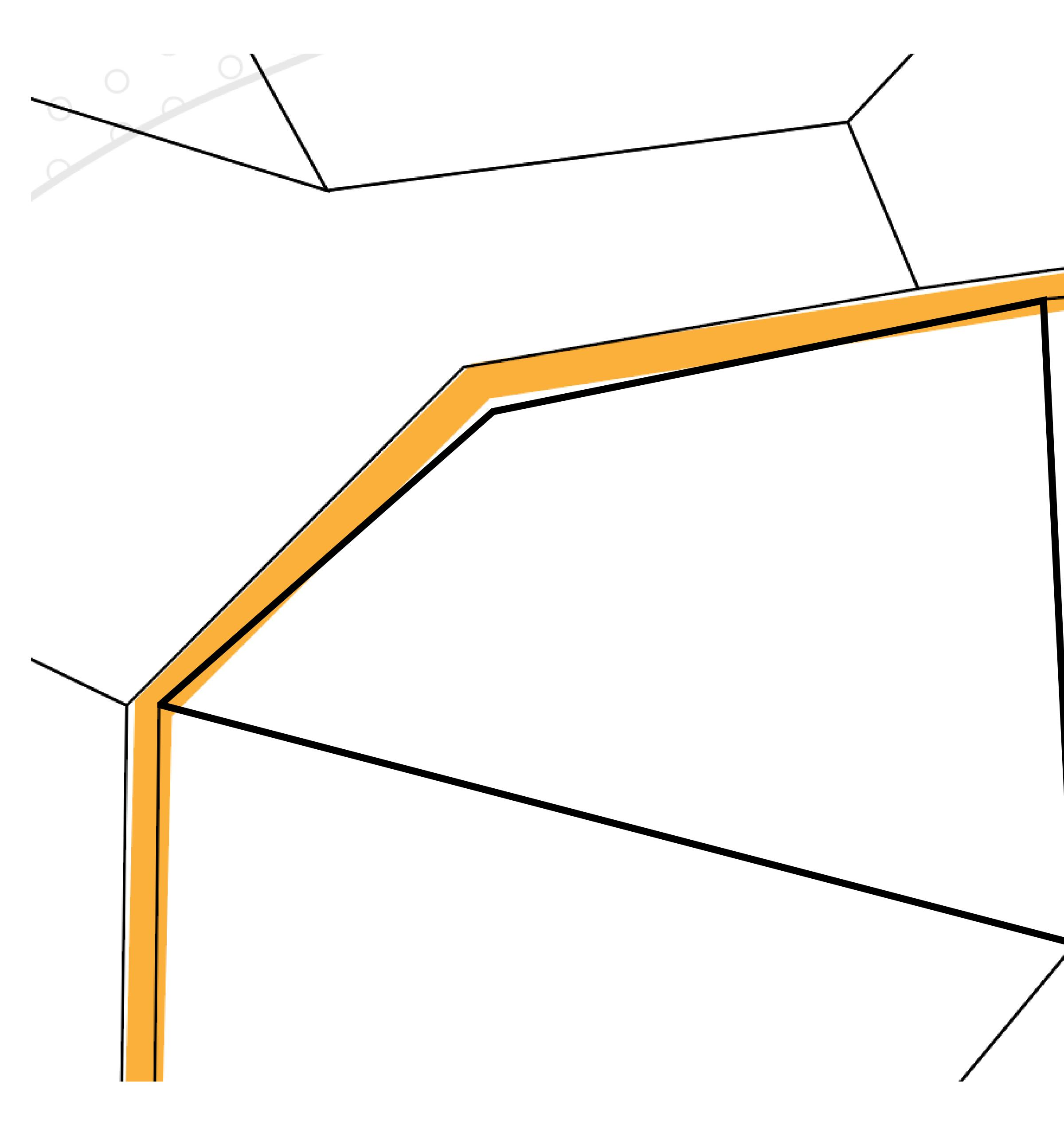
SOUTH PORT ROAD



PLOTL0917BOUNDARY: 4.58 KM



PLOT



OFFICIAL PERSPECTIVE SHEET FOR FILING Indicate vantage point for each drawing. Copy and mark each sheet required prior to filing.

Guide - Vantage point should be indicated as shown in the diagram:

