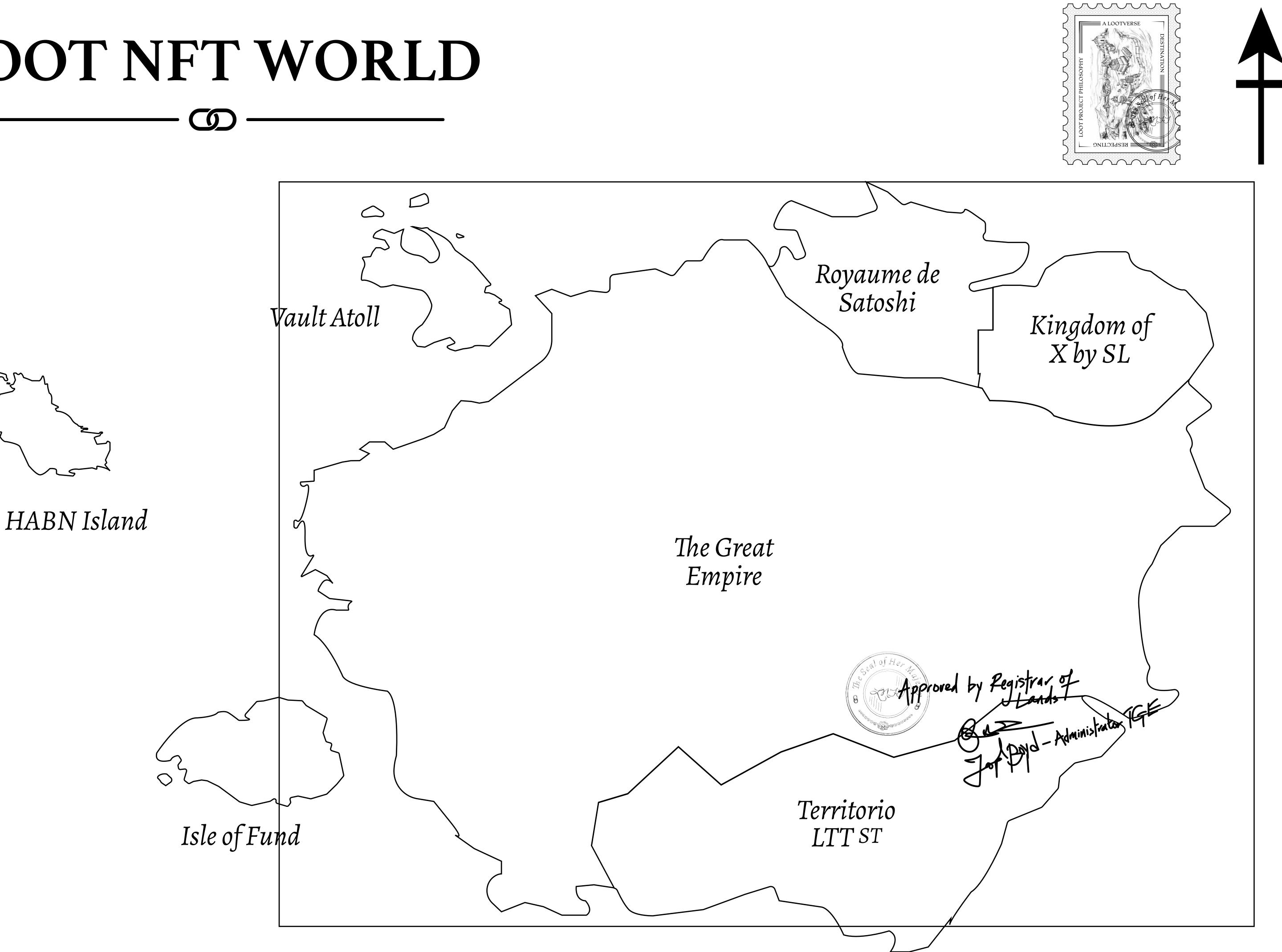
# LOOT NFT WORLD

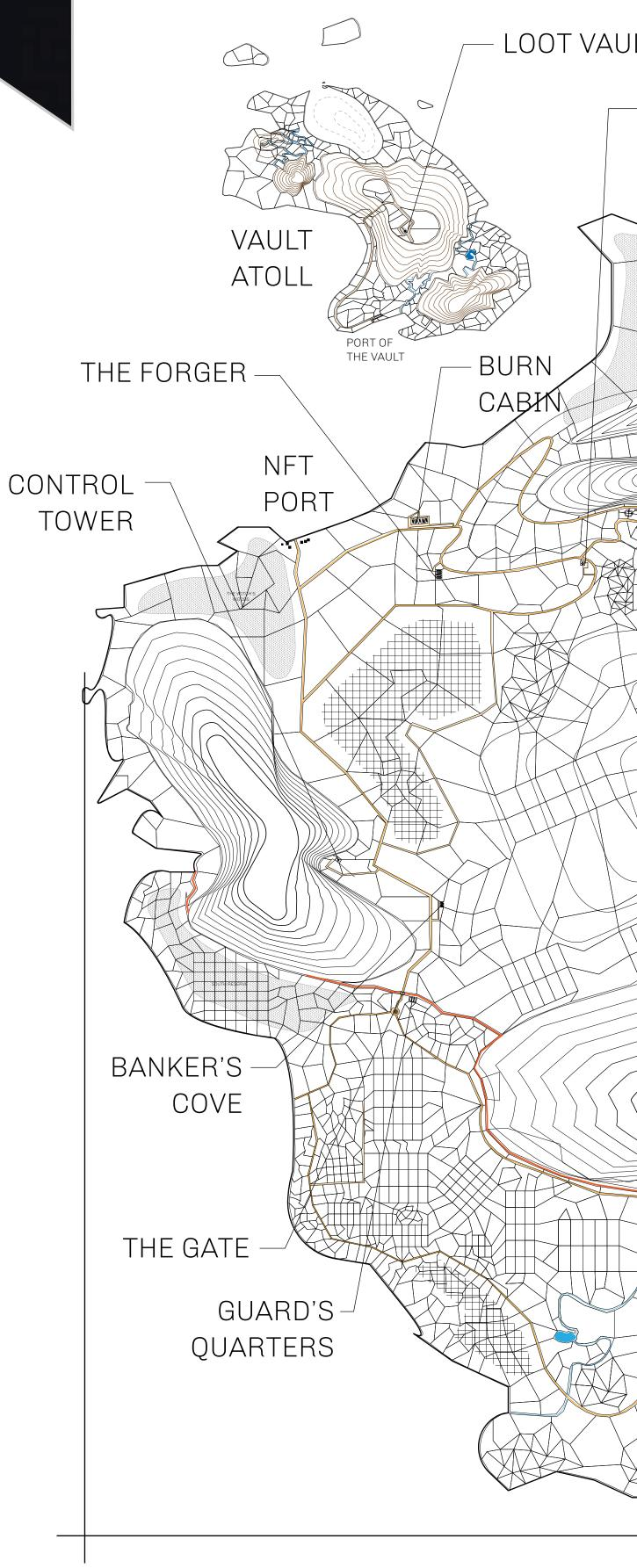




### HER MAJESTY'S GATED WORLD


The largest surface area of all of the realms, the great empire COASTLINE 462.64 KM (287.47 MILES) is the most populous country and second only as economic BORDERS powerhouse to X by SL. Within its borders, the parliament sits, HIGHEST POINT MOUNT ARES +8120 M banks issue BUN, LTT, and USDC credits, auctions happen in the LOWEST POINT NFT PORT 0 M arena, NFTs are minted and custodied, in addition to containing PLOTS 2284 other commercial activities. Following the last war, border SCALE 1:50000 controls are tight and only persons invited can come in. - LOOT VAULT ACCOUNTANT'S LAIR ARENA CROWN'S PODIUM VAULT DWARF'S CHAMBER ATOLL INTERCHANGE TOWER PORT OF THE VAULT BURN CABIN NFT PORT  $\sim$  $( \bigcirc )$ COVE GUARD'S QUARTERS

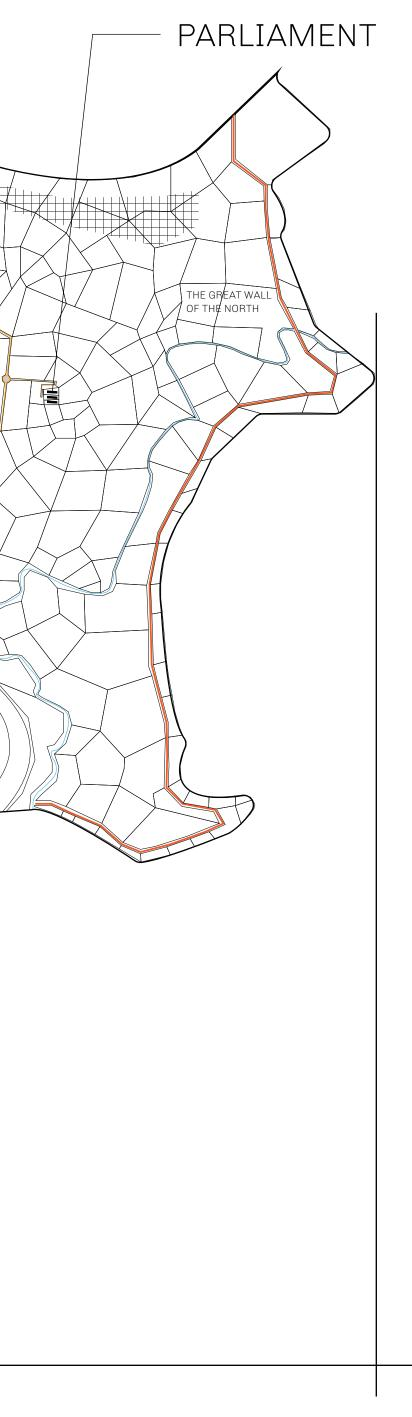
GEOGRAPHY



# OCEAN, ROYAUME DE SATOSHI, X BY SL & TERRITORIO LTT ST









# H.M. LNFT Land Registry


ADMINISTRATIVE AREA


OWNER ENTITLEMENT

THE GREAT

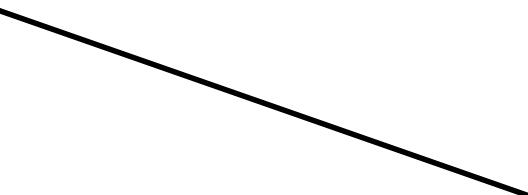
Type-A: 0.1% Mint 4 NFT St

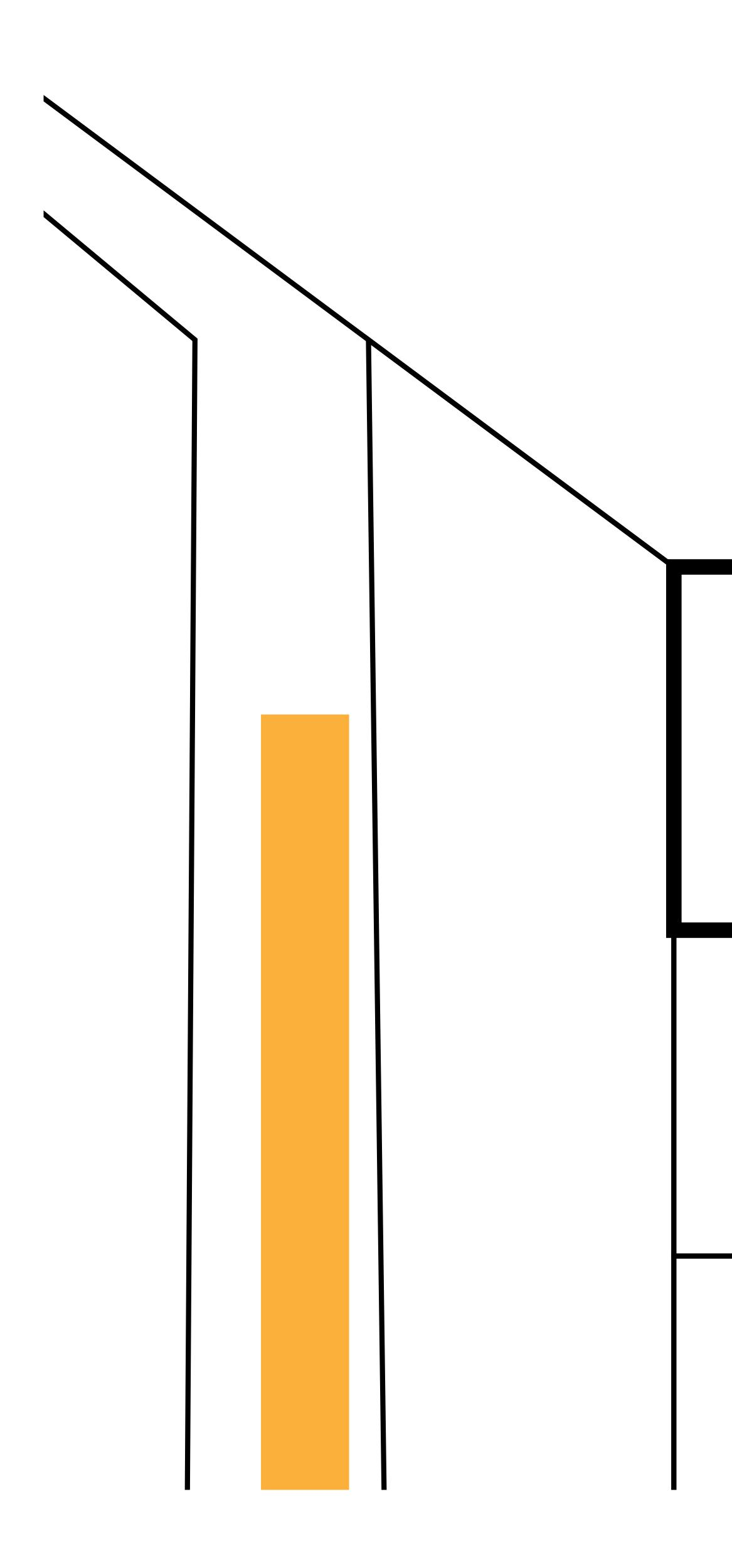
|                      |                            | TITLE NUMBER<br>L0017-160721 |                 |               |  |
|----------------------|----------------------------|------------------------------|-----------------|---------------|--|
| Y                    |                            |                              |                 |               |  |
| EMPIRE               | ISSUED                     | 16 July 2021                 | Jo.J.           | SCALE 1/50000 |  |
| of all BUN<br>tories | sales in recei             | ved Credits and co           | nvertible to US | SDC ERC20     |  |
|                      |                            |                              |                 |               |  |
|                      |                            |                              |                 |               |  |
|                      |                            |                              |                 |               |  |
|                      |                            |                              |                 |               |  |
|                      | PLOT LOO17<br>BOUNDARY:0.6 | 36 KM                        |                 |               |  |
|                      |                            |                              |                 |               |  |
|                      |                            |                              |                 |               |  |
|                      |                            |                              |                 |               |  |
|                      |                            |                              |                 |               |  |
|                      | PLOT LOO18                 |                              |                 |               |  |
|                      |                            |                              | OT 1 0010       |               |  |
|                      |                            | ΓL                           | OT LOO19        |               |  |
|                      |                            |                              |                 |               |  |
|                      |                            |                              |                 |               |  |
|                      | PLOT LOO2O                 |                              |                 |               |  |
|                      |                            |                              |                 |               |  |
|                      |                            |                              |                 |               |  |
| TREASURY<br>ROAD     | /                          |                              |                 |               |  |
|                      |                            |                              |                 |               |  |





- BANKER'S COVE B1
- BANKER'S COVE
- BANKER'S COVE B2
- BANKER'S COVE B3
- BANKER'S COVE
  B4





### **OFFICIAL PERSPECTIVE SHEET FOR FILING**

Indicate vantage point for each drawing. Copy and mark each sheet required prior to filing.

Guide - Vantage point should be indicated as shown in the diagram:

