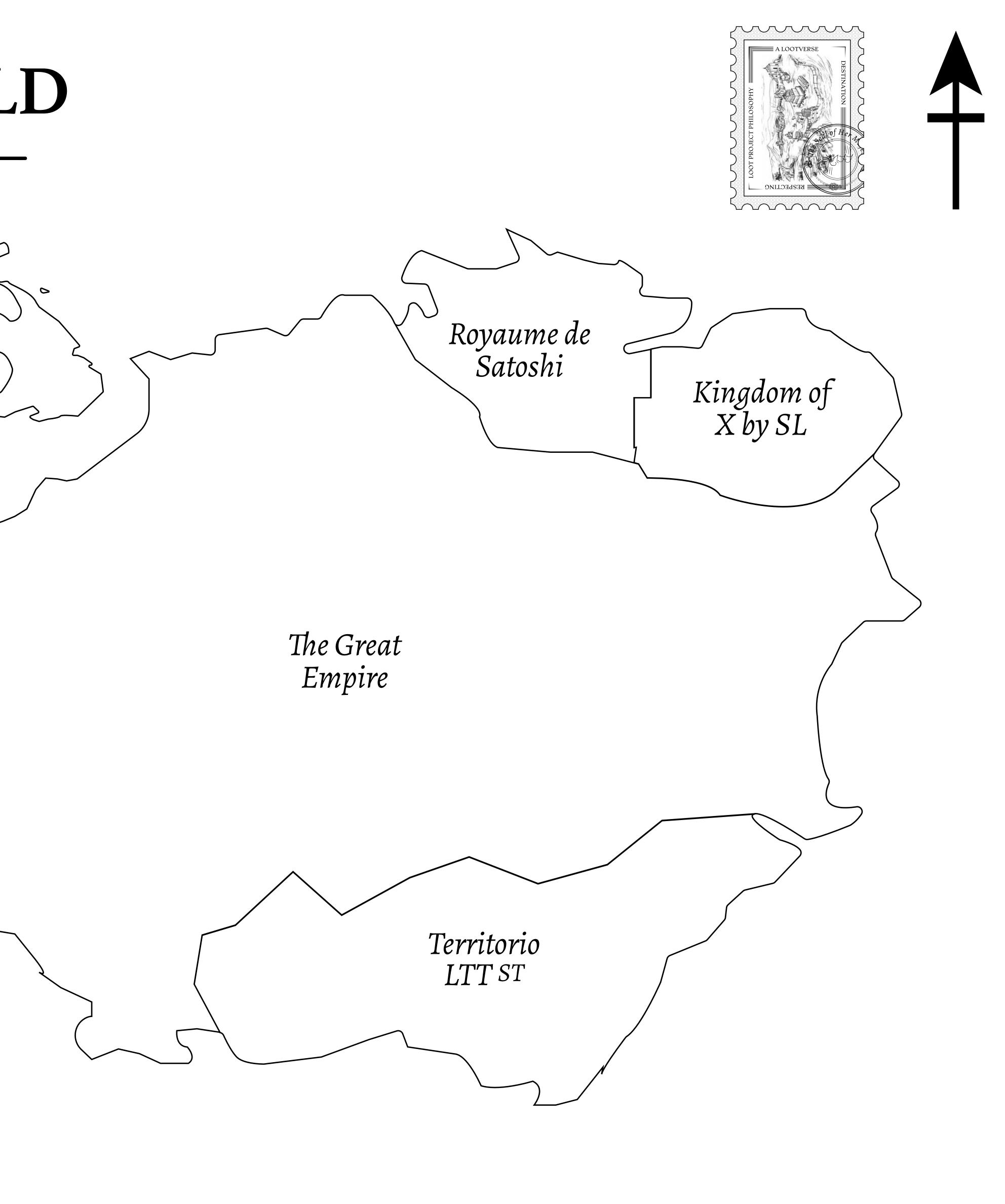
### LOOT NFT WORLD $\int$

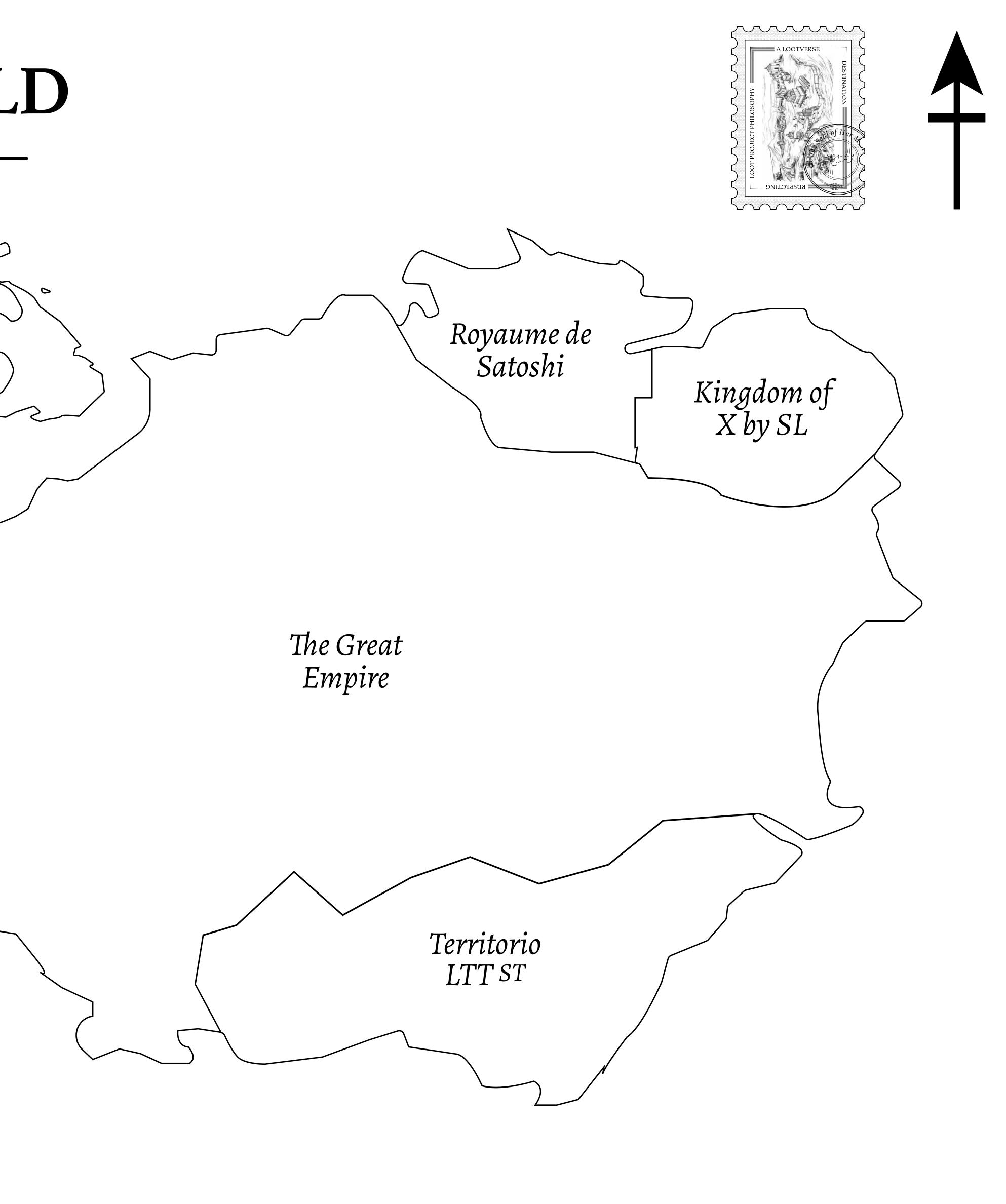


 $\bigcirc$ 



Isle of Fund

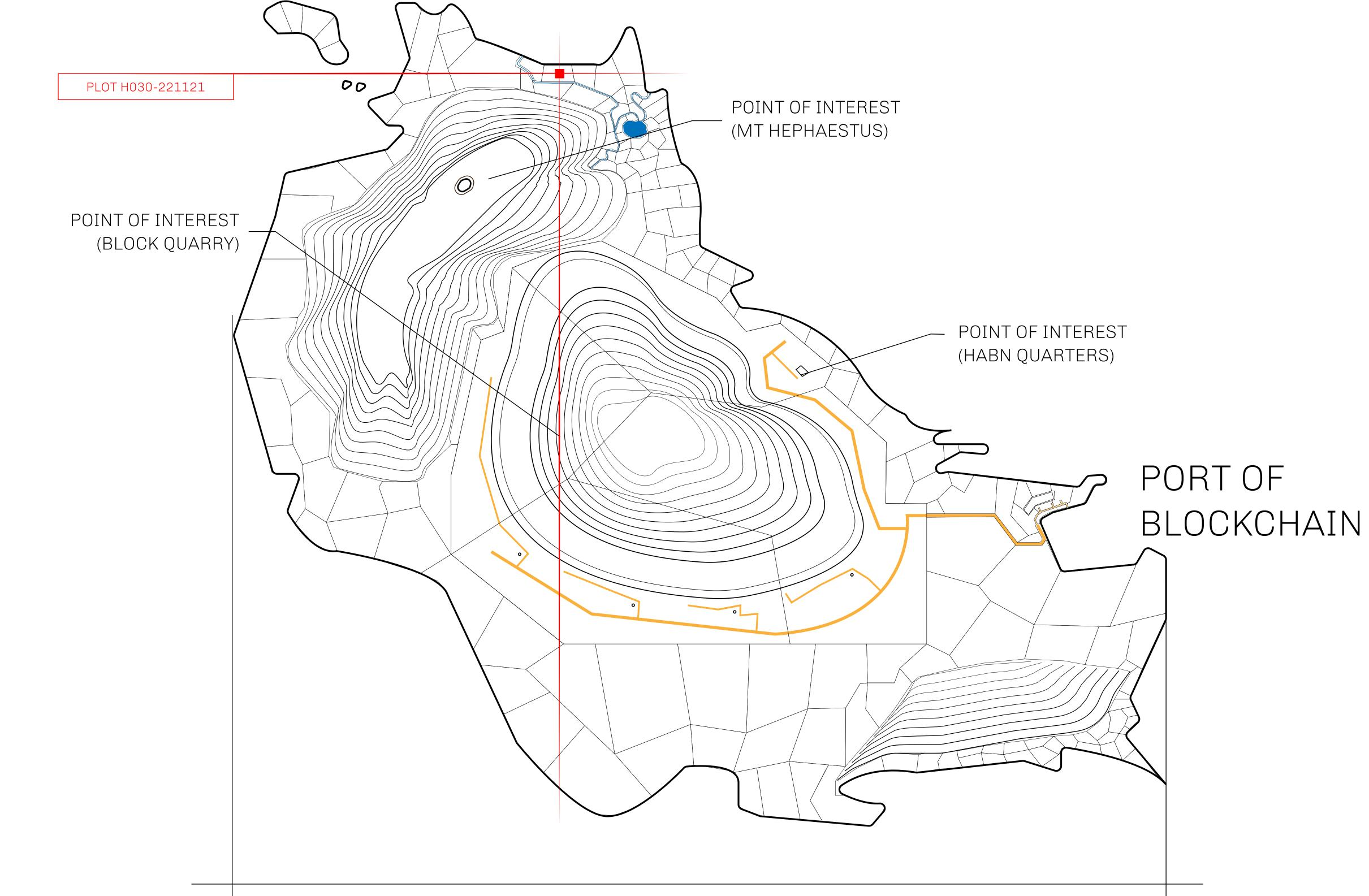







#### THE BLOCK PEOPLE

HABN Island is the home of the Block Quarry, the operations center of the sophisticated tools that power financial transactions in the World. BUN, LTT, USDC, USDC platform credits, and NFT transactions and audits are handled on this island.




#### GEOGRAPHY

COASTLINE BORDERS HIGHEST POINT LOWEST POINT PLOTS SCALE 63.72 KM (39.59 MILES) OCEAN MT HEPHAESTUS +2097 M PORT OF BLOCKCHAIN -95 M 181 1:50000









### H.M. LNFT Land Registr

ADMINISTRATIVE AREA

OWNER ENTITLEMENT

HABN ISI

**Type W-HABN: Mint 4 NFT Stories** 


# -1031


# PLOTH029


	TITLE NUMBER H030-221121			
ry				
SLAND	ISSUED	22 November 2021	Jo.J.	SCALE 1/50000
				Seal of Mer 4

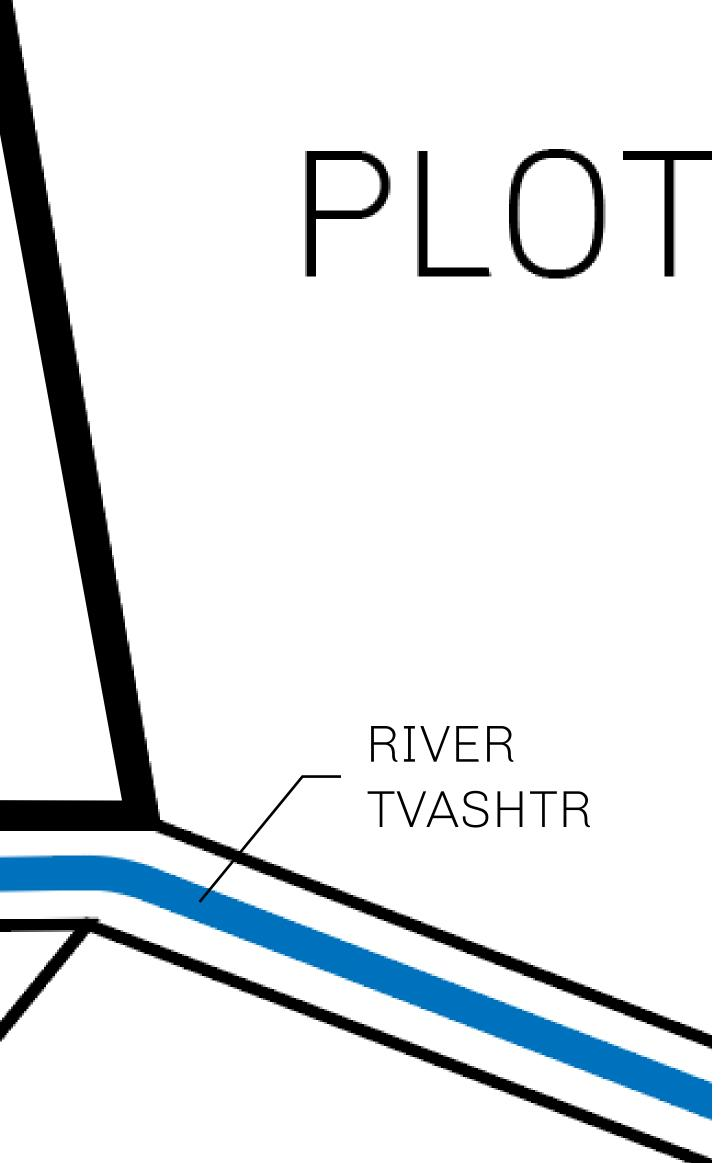


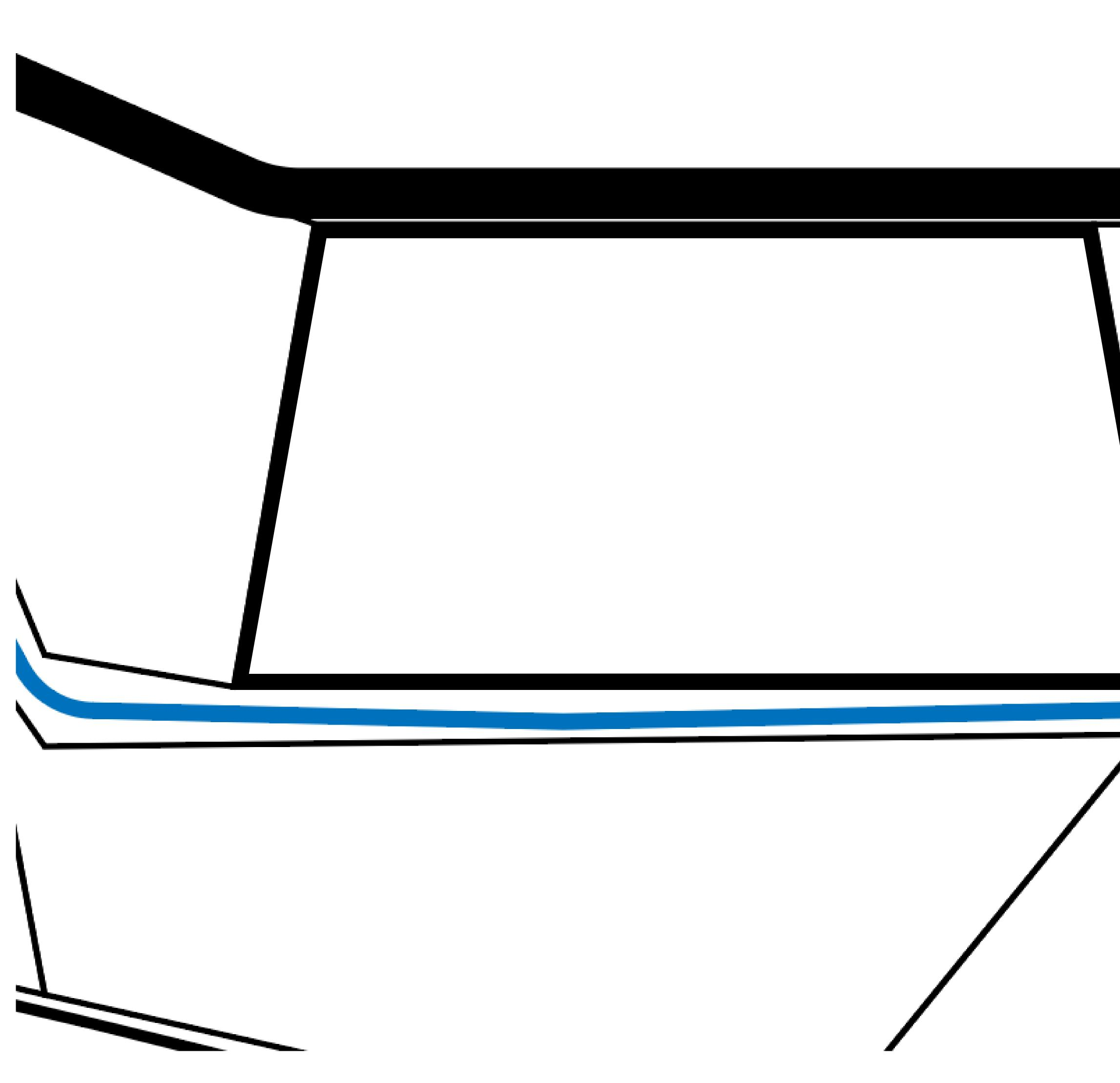
## PLOT H030 BOUNDARY: 2.62 KM











OFFICIAL PERSPECTIVE SHEET FOR FILING

Indicate vantage point for each drawing. Copy and mark each sheet required prior to filing.

Guide - Vantage point should be indicated as shown in the diagram:

