







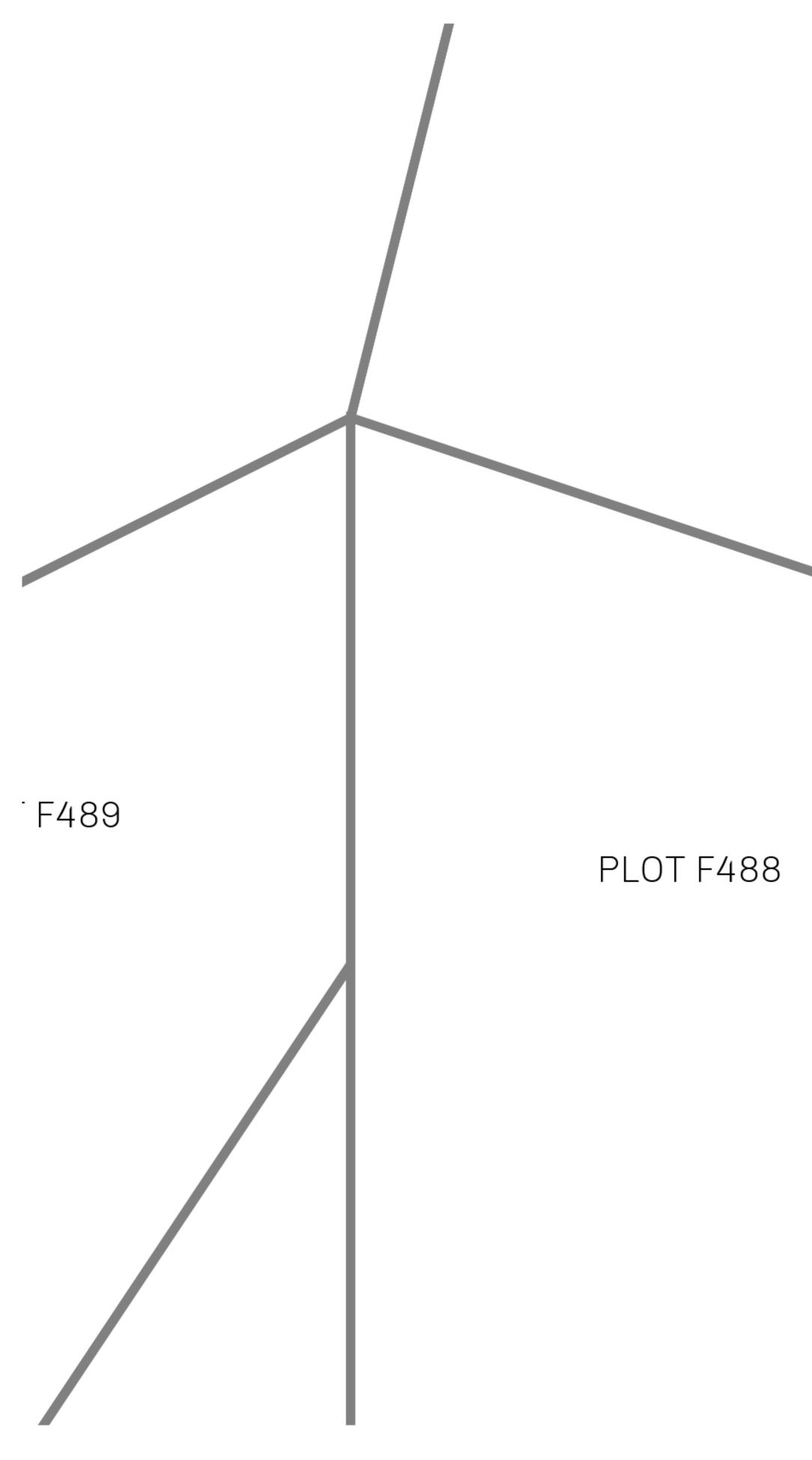
H.M. LNFT Land Registry

ADMINISTRATIVE AREA


OWNER ENTITLEMENT

ISLE OF


Type W-IOF: S (rewarded in C

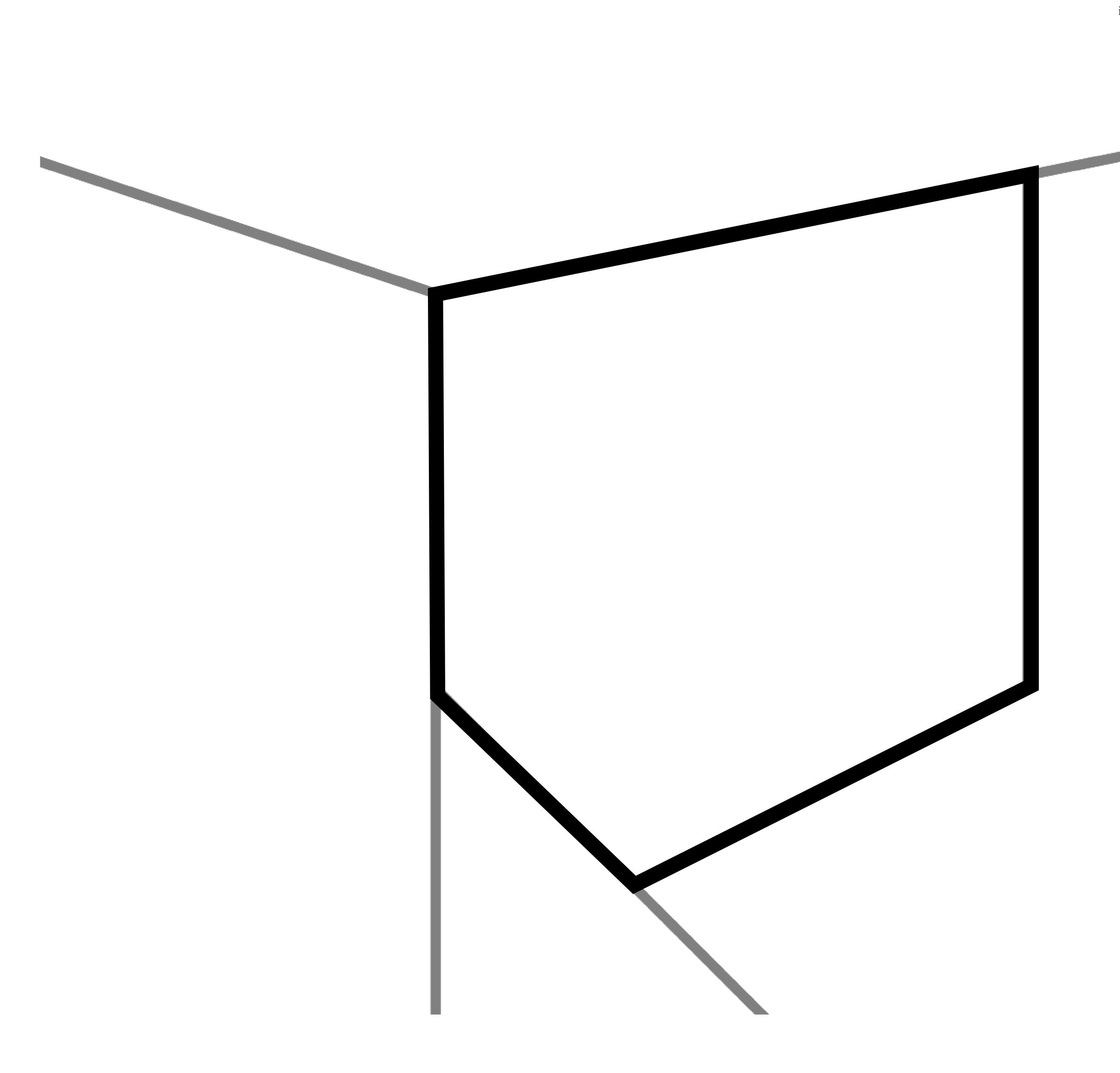


y	TITLE NUMBER	
	F487-221121	
FUND	ISSUED 20 November 2021 Jaj.	SCALE 1/50000
	1% of all BUN sales based on number of NFT [int 4 NFT Stories	Stories minted
		-CE
	PLOT F486	
	PLOT F487 BOUNDARY: 1.46 KM	



PLOT F483





OFFICIAL PERSPECTIVE SHEET FOR FILING Indicate vantage point for each drawing. Copy and mark each sheet required prior to filing.

Guide - Vantage point should be indicated as shown in the diagram:

N Λ \

