





H.M. LNFT Land Registry

ADMINISTRATIVE AREA

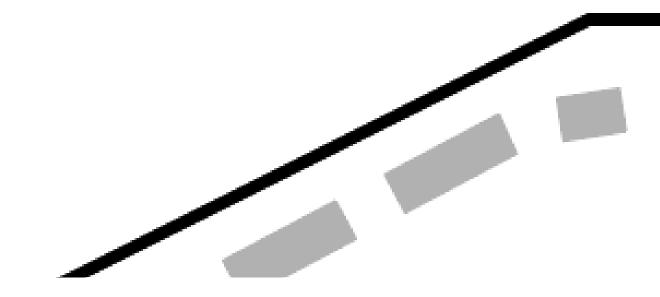
OWNER ENTITLEMENT

ISLE OF

Type W-IOF: S (rewarded in C


OCEAN

JT F443



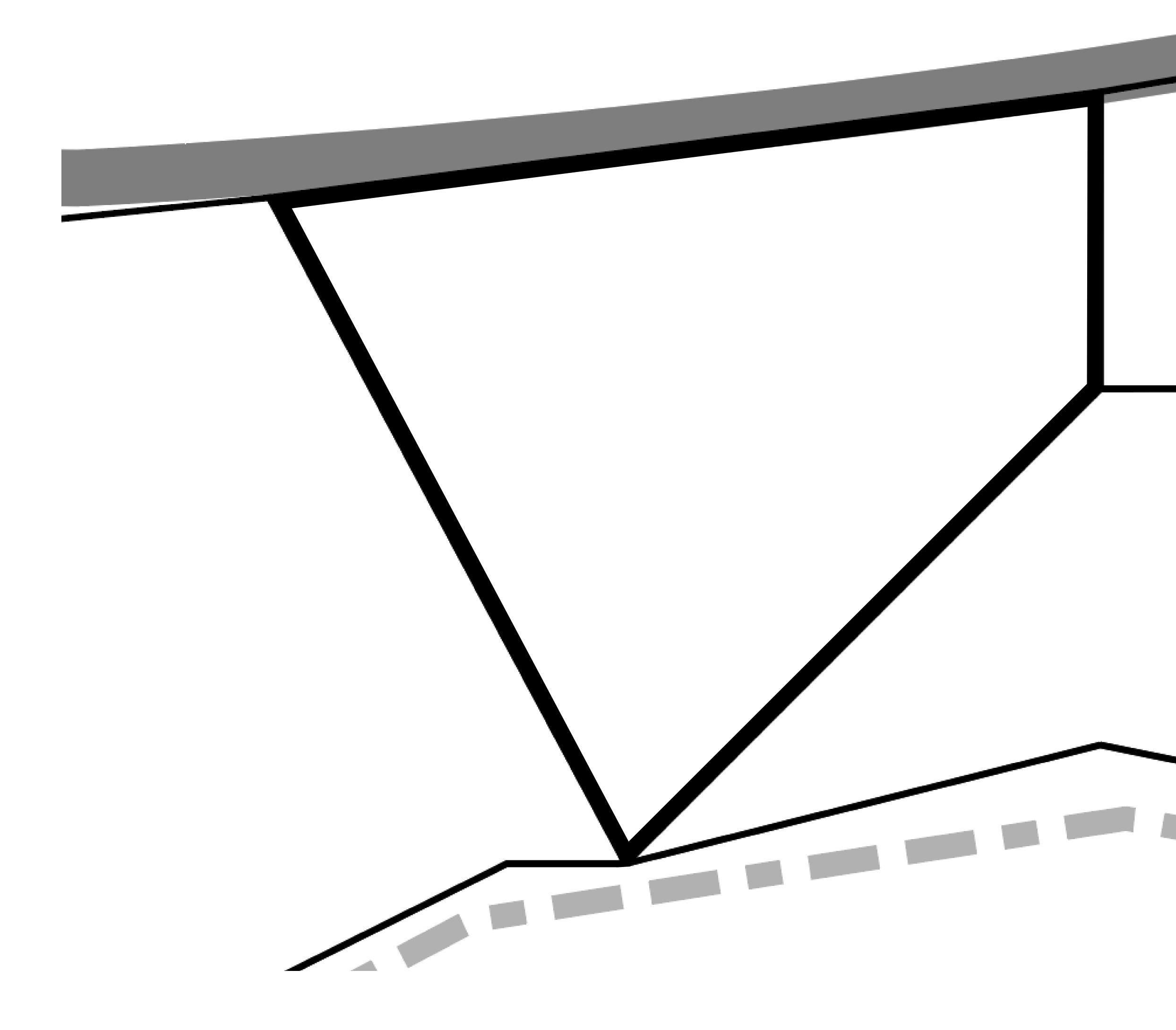
	TITLE NUMBER			
y	F444-221121			
FUND	ISSUED	22 November 2021	Jo.J.	SCALE 1/50000
Share of 0.1% of all BUN sales based on number of NFT Stories minted Credits); Mint 4 NFT Stories				
				2253352aa

PLOT F444 BOUNDARY: 2.79 KM



PLOT F435





OFFICIAL PERSPECTIVE SHEET FOR FILING

Indicate vantage point for each drawing. Copy and mark each sheet required prior to filing.

Guide - Vantage point should be indicated as shown in the diagram:

N . \mathbf{N}

