







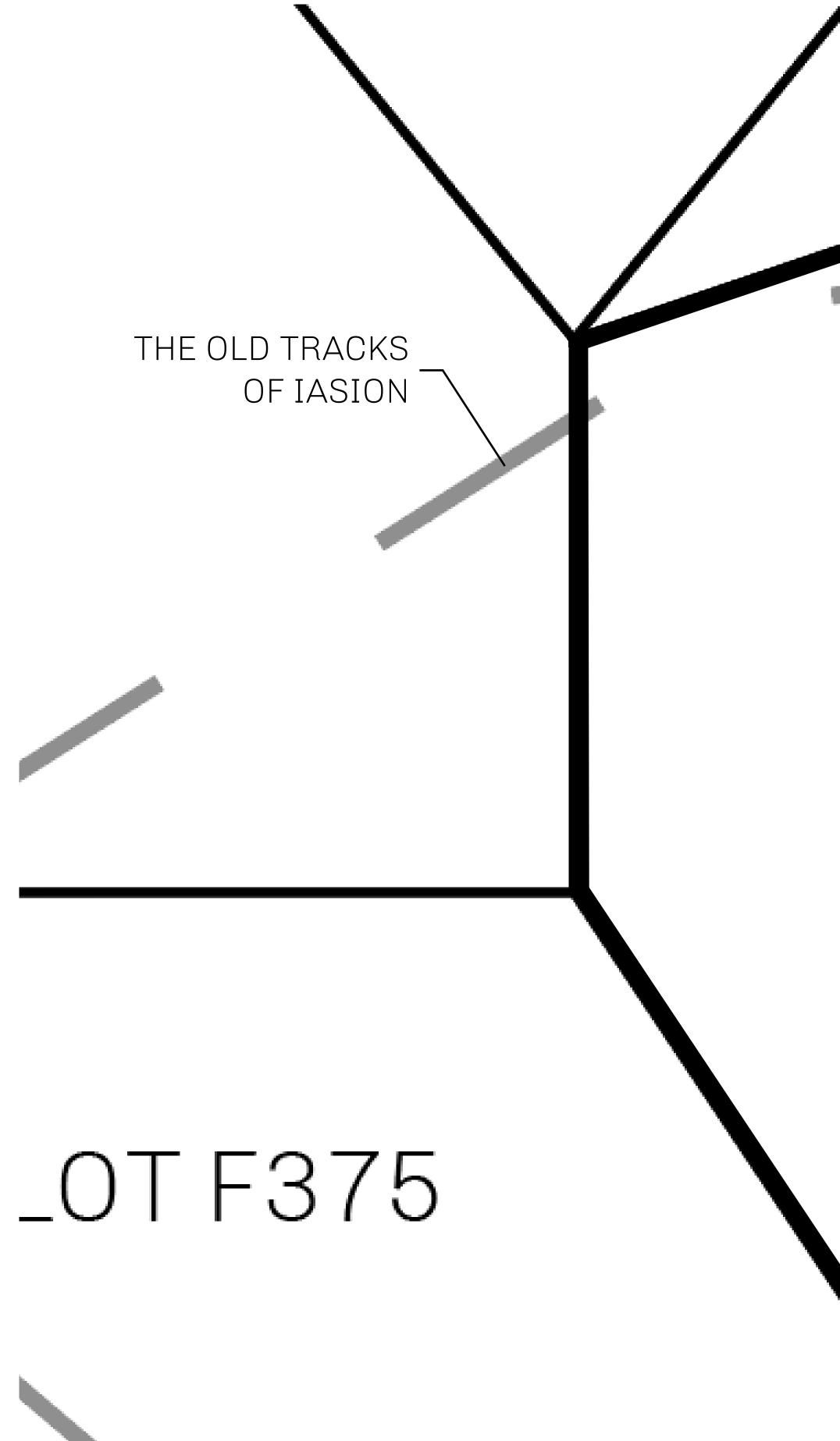
## H.M. LNFT Land Registry

ADMINISTRATIVE AREA


OWNER ENTITLEMENT

**ISLE OF** 

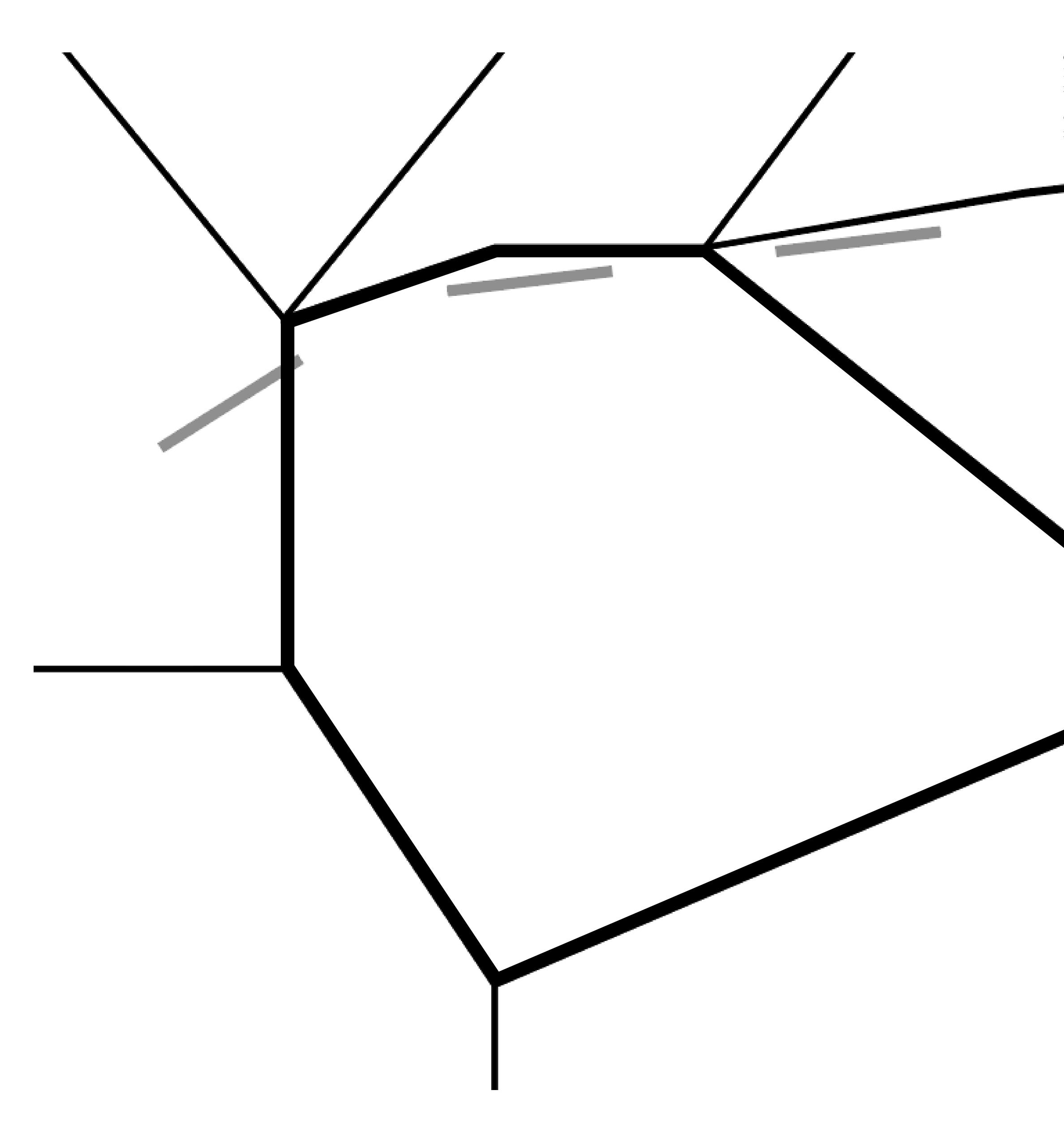
Type W-IOF: S (rewarded in C



	TITLE NUMBER <b>F378-221121</b>			
<b>Y</b> FUND				
	ISSUED	22 November 2021	Jo.J.	SCALE 1/50000
Share of 0.1% Credits); Mint		sales based on numb	er of NFT	Stories minted
,		/		a a a a a a a a a a a a a a a a a a a
PLC	)TF	378		
BOUNE	ARY: 3	3.23 KM		



## PLOT F3



OFFICIAL PERSPECTIVE SHEET FOR FILING

Indicate vantage point for each drawing. Copy and mark each sheet required prior to filing.

Guide - Vantage point should be indicated as shown in the diagram:

