







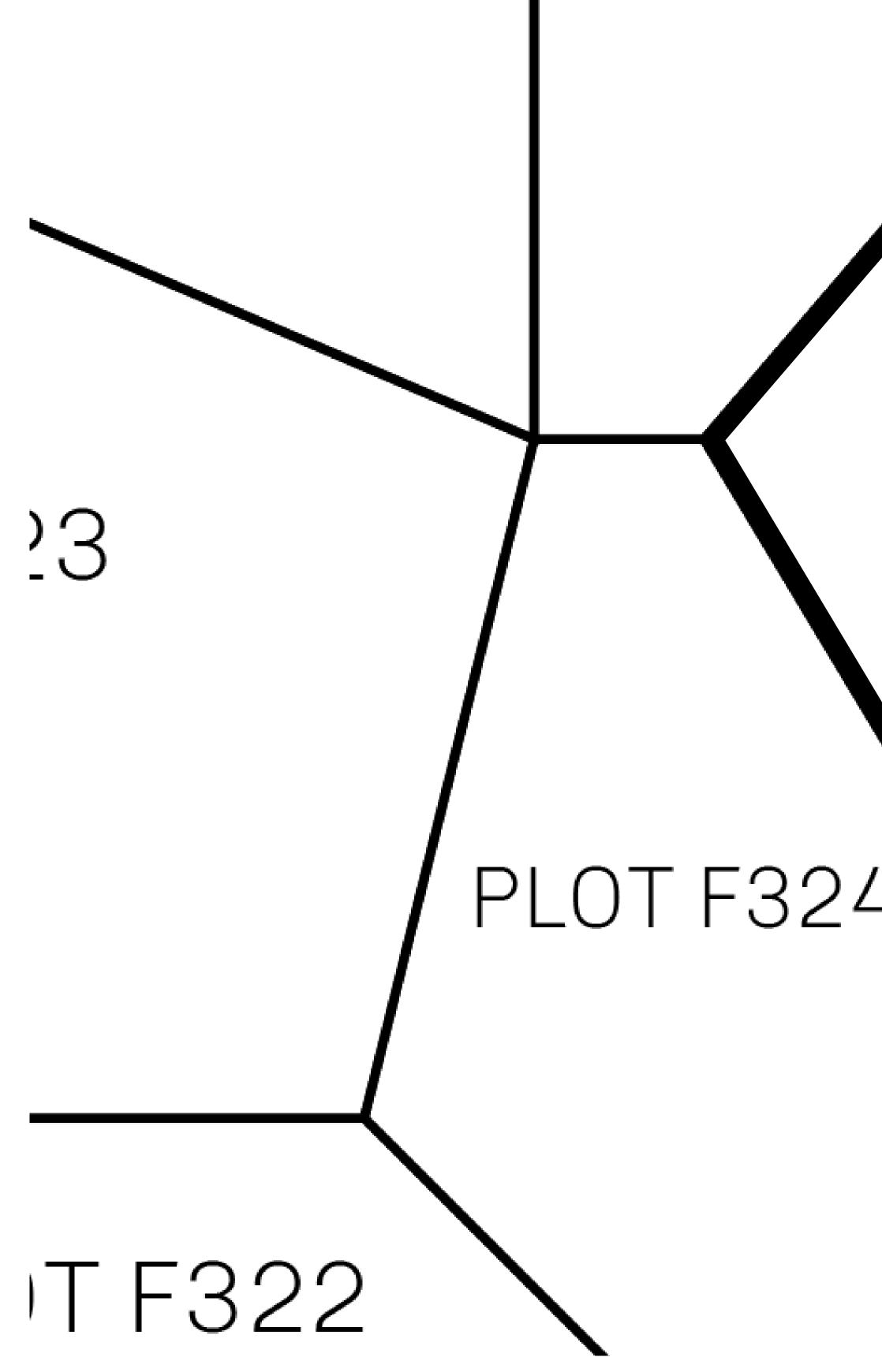
H.M. LNFT Land Registry

ADMINISTRATIVE AREA

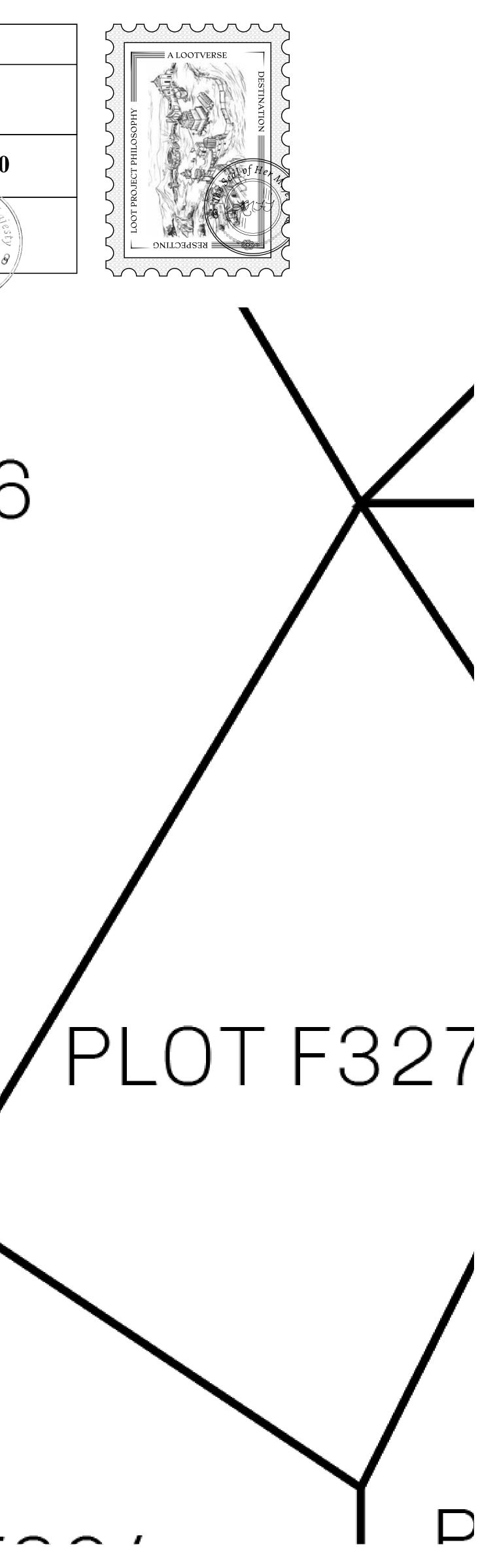
OWNER ENTITLEMENT

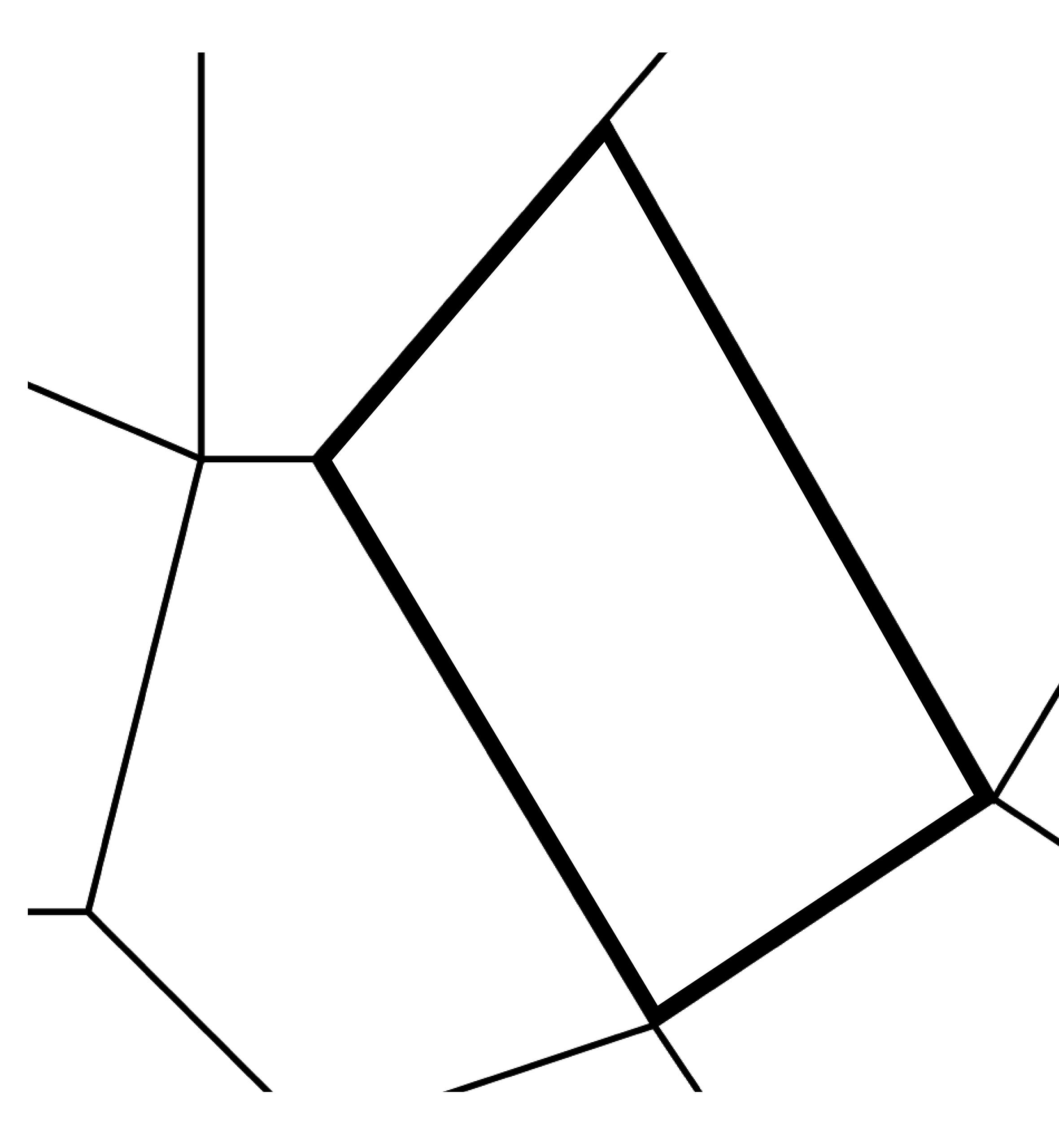
ISLE OF F

Type W-IOF: S (rewarded in C



| | TITLE NUMBER F325-221121 | | | |
|---------------------------------|------------------------------------|--------------------|--------------|--|
| y | | | | |
| FUND | ISSUED | 22 November 2021 | Jo.J. | SCALE 1/50000 |
| Share of 0.1% Credits); Mint | | sales based on num | ber of NFT S | Stories minted |
| ` | | / | | Section Sectio |
| | | | | |
| | | | | |
| | | N PL | .OT | F326 |
| | | | | |
| | | | | |
| | | | | |
| | | | | |
| | ∖ — г | | | |
| | | -325 | | |
| BOUN | DARY: | 2.62 KM | | |
| | | | | |
| | | | | |
| 4 | | | | |
| | | | | |
| | | | | |
| | | | | |
| | | | | |
| | | X | | |
| | | | — ' | ~ - - |





OFFICIAL PERSPECTIVE SHEET FOR FILING Indicate vantage point for each drawing. Copy and mark each sheet required prior to filing.

Guide - Vantage point should be indicated as shown in the diagram:

\ Ν - _

