


DEMETER'S OVERPASS PORT OF FINANCE PLOT F300-221121






## H.M. LNFT Land Registr

ADMINISTRATIVE AREA

OWNER ENTITLEMENT

**ISLE OF** 

**Type W-IOF:** (rewarded in C

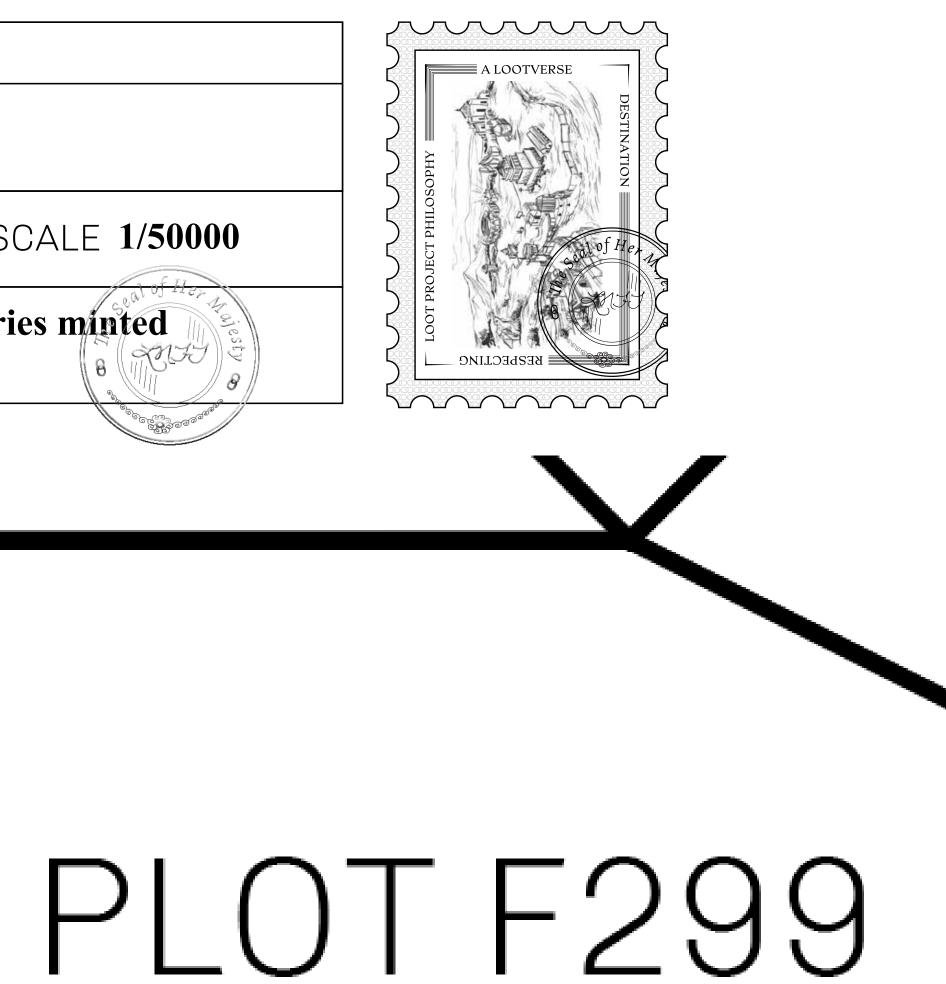


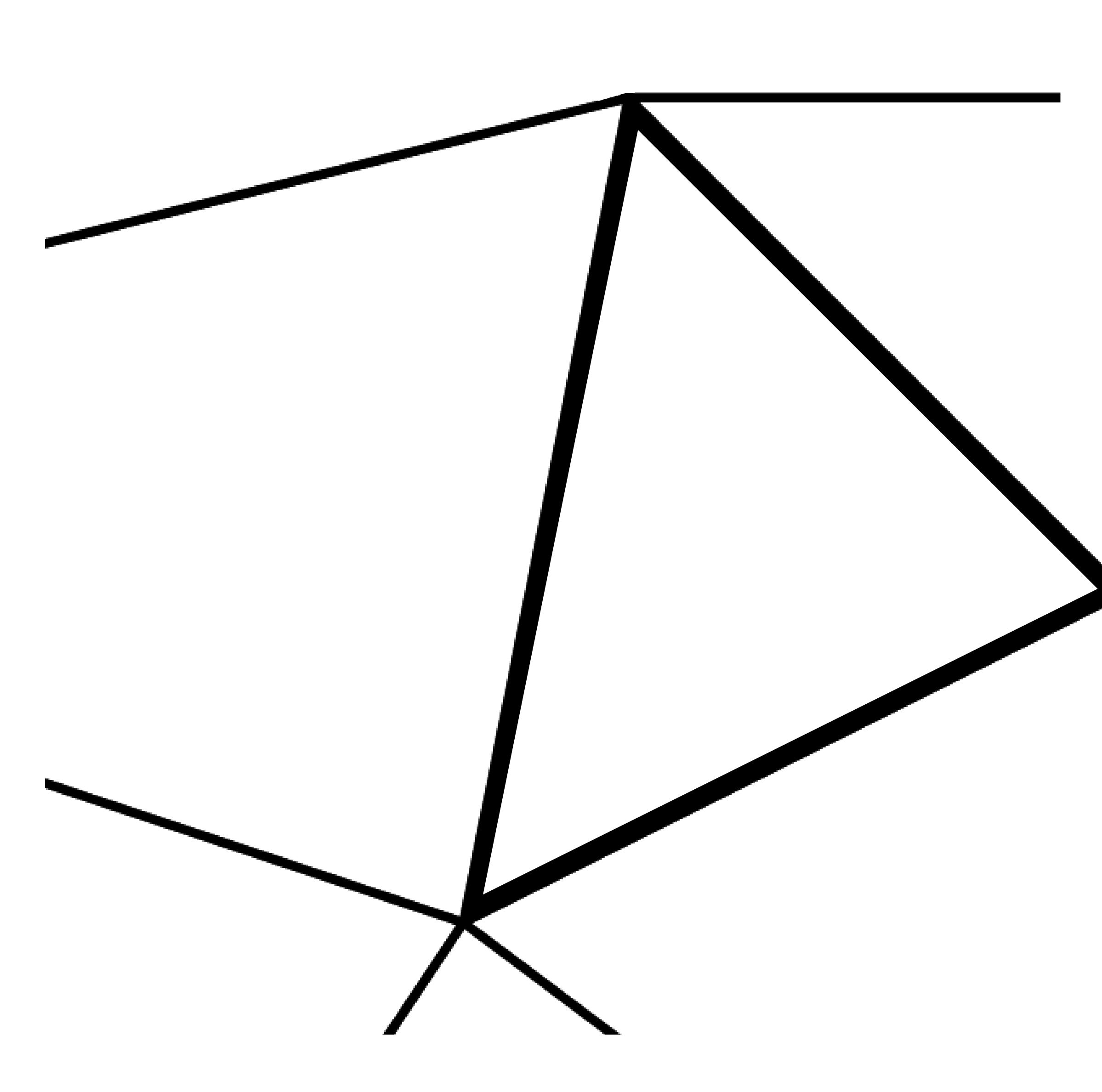
# )TF301

	TITLE NUMBER			
y		F300-221121		
FUND	ISSUED	22 November 2021	I. SCALE 1/50000	
Share of 0.1% Credits); Mint		sales based on number of <b>N</b> ries	FT Stories minted	

## PLOT F300 BOUNDARY: 1.78 KM

## PLOT F297





## OFFICIAL PERSPECTIVE SHEET FOR FILING

Indicate vantage point for each drawing. Copy and mark each sheet required prior to filing.

Guide - Vantage point should be indicated as shown in the diagram:

N \ \

