







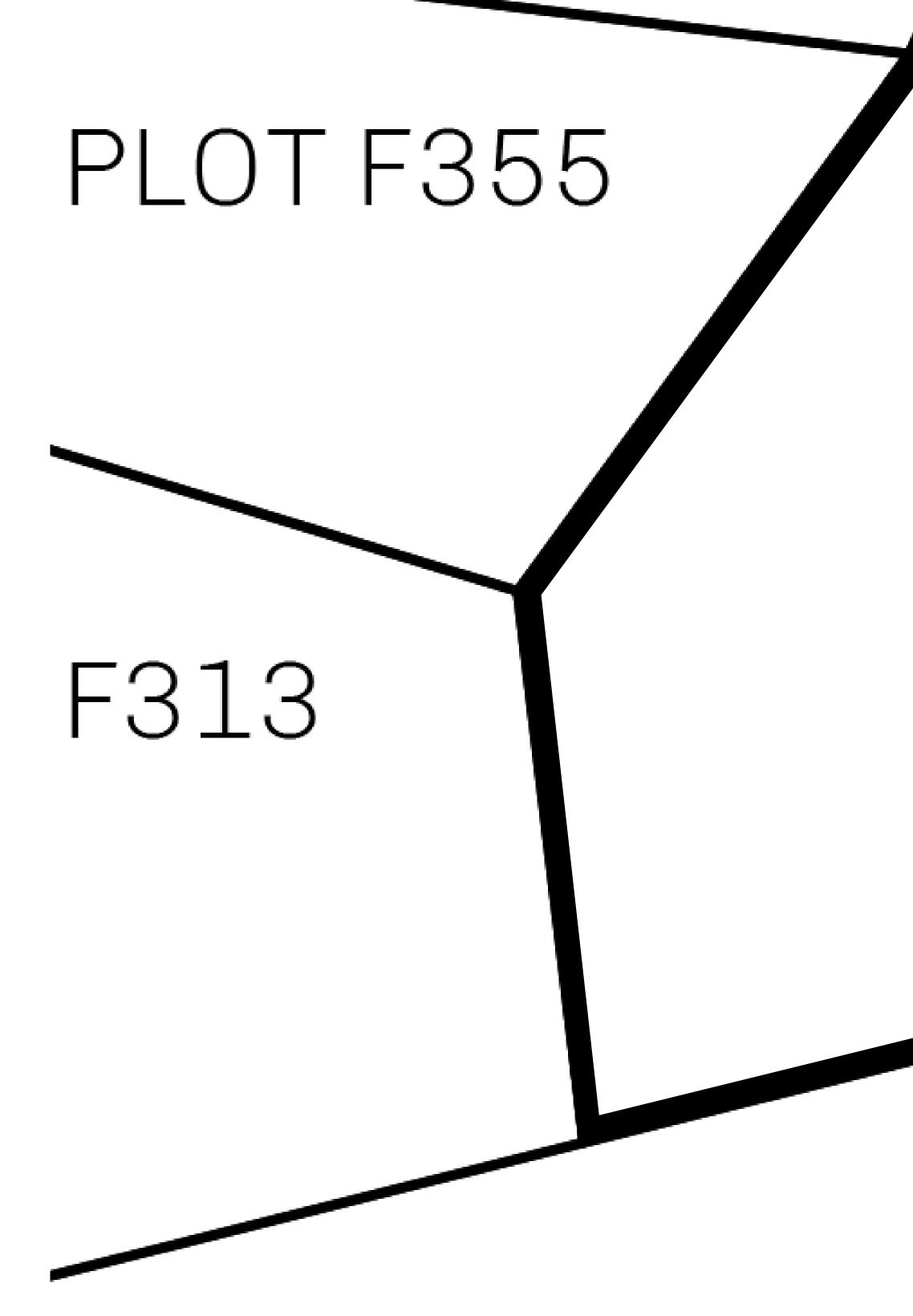
H.M. LNFT Land Registry

ADMINISTRATIVE AREA

OWNER ENTITLEMENT

ISLE OF


Type W-IOF: S (rewarded in C



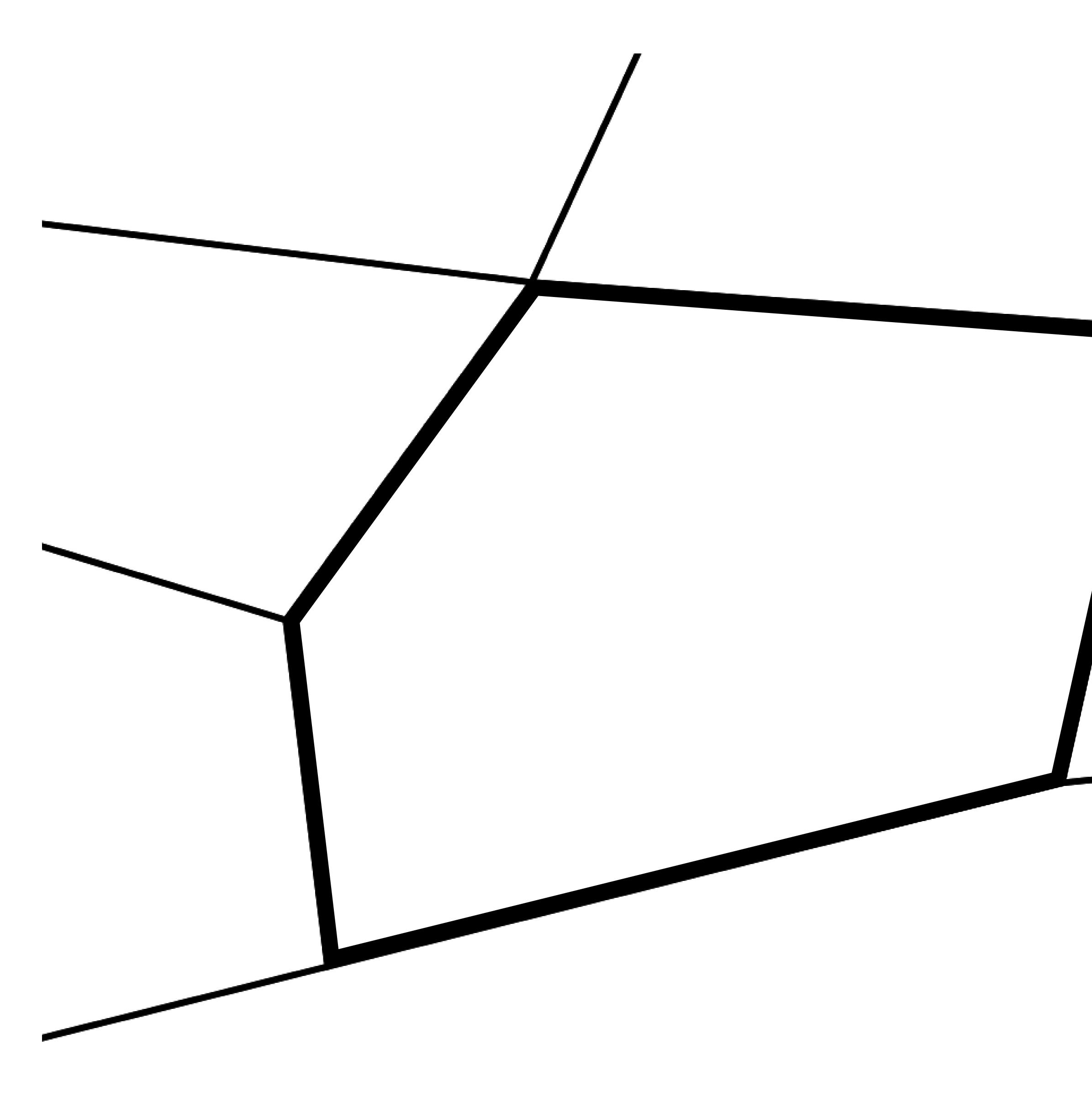
	TITLE NUMBER			
y	F258-221121			
FUND	ISSUED	22 November 2021	Je.	SCALE 1/50000
Share of 0.1% of all BUN sales based on number of NFT Stories minted Credits); Mint 4 NFT Stories				
/				Concession and a series

PLOT F258 boundary: 2.95 km





PLO



OFFICIAL PERSPECTIVE SHEET FOR FILING

Indicate vantage point for each drawing. Copy and mark each sheet required prior to filing.

Guide - Vantage point should be indicated as shown in the diagram:

