







H.M. LNFT Land Registry

ADMINISTRATIVE AREA

OWNER ENTITLEMENT


ISLE OF


Type W-IOF: S (rewarded in C

PLOT F348

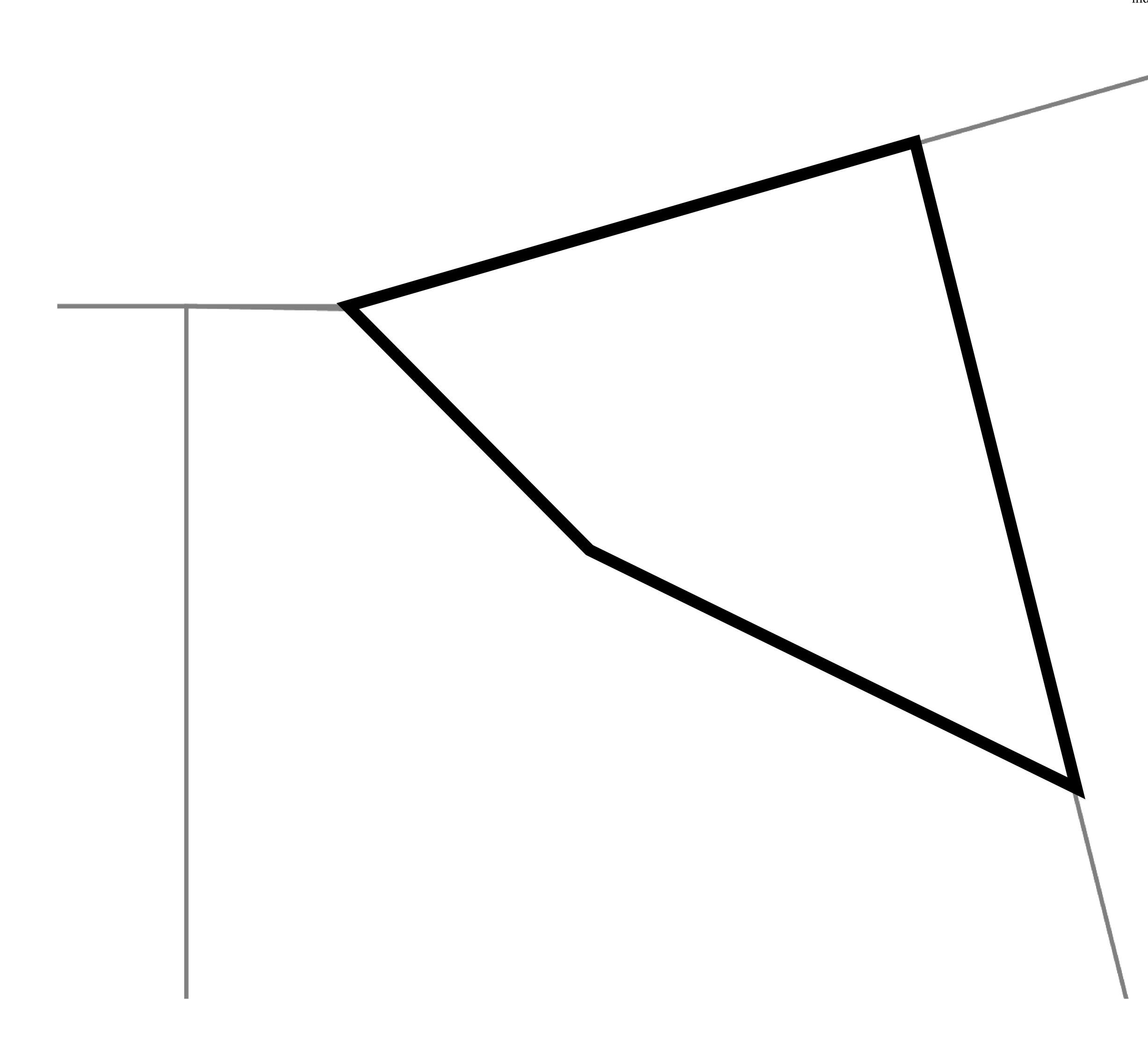
PLOT F219

	TITLE NUMBER F222-041021			
Y				
FUND	ISSUED	4 October 2021	Jo.J.	SCALE 1/50000
Share of 0.1% Credits); Mint		sales based on nur ries	nber of NFT S	Stories minted
				Contraction of the second seco
PLOT F3	46			
	PI OT	FF222-041021		
		NDARY: 3.42 KM		
PLOT F2	21			





PLOT F226



OFFICIAL PERSPECTIVE SHEET FOR FILING

Indicate vantage point for each drawing. Copy and mark each sheet required prior to filing.

Guide - Vantage point should be indicated as shown in the diagram:

