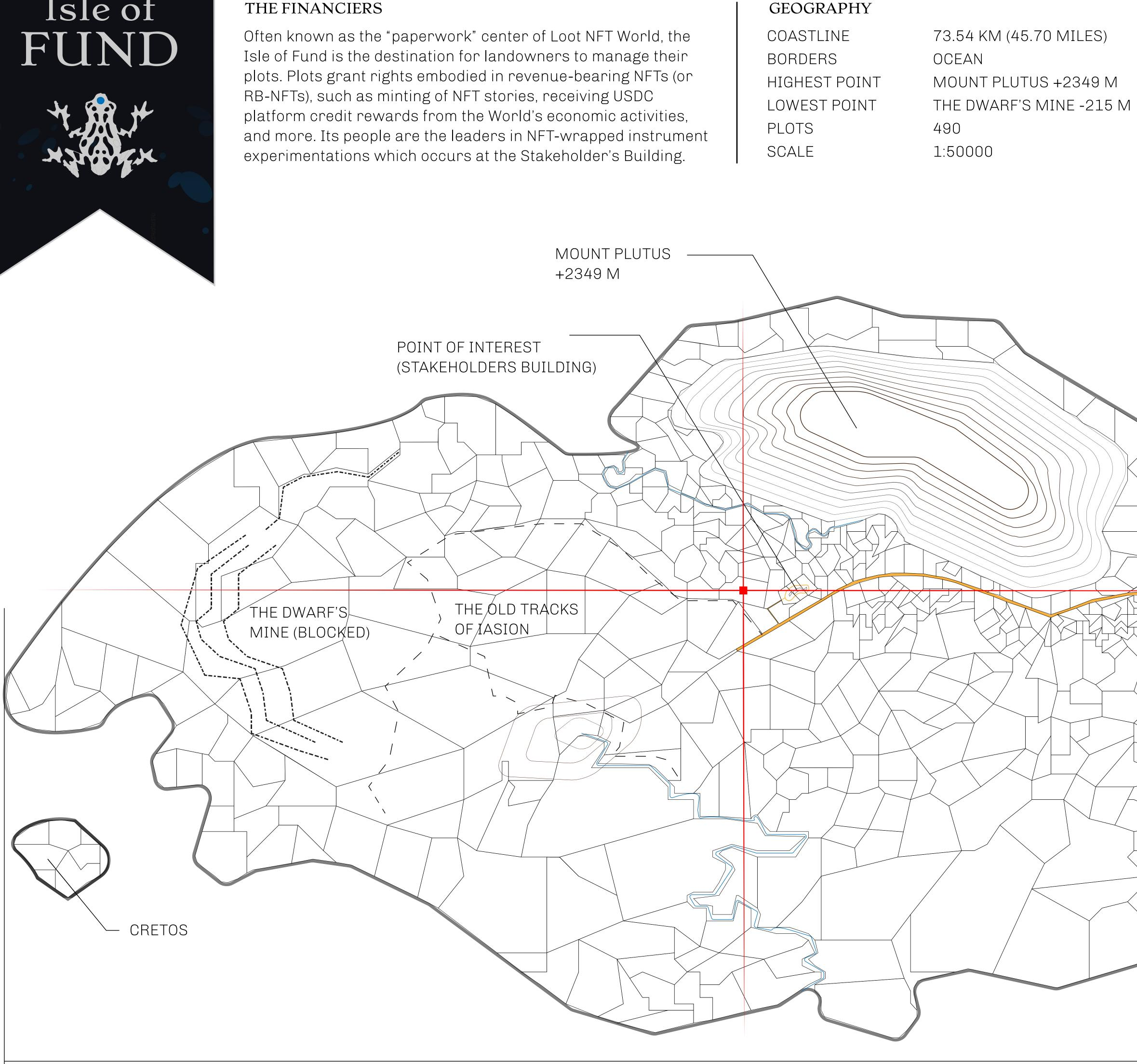


THE FINANCIERS







DEMETER'S OVERPASS PORT OF FINANCE PLOT F022-221121



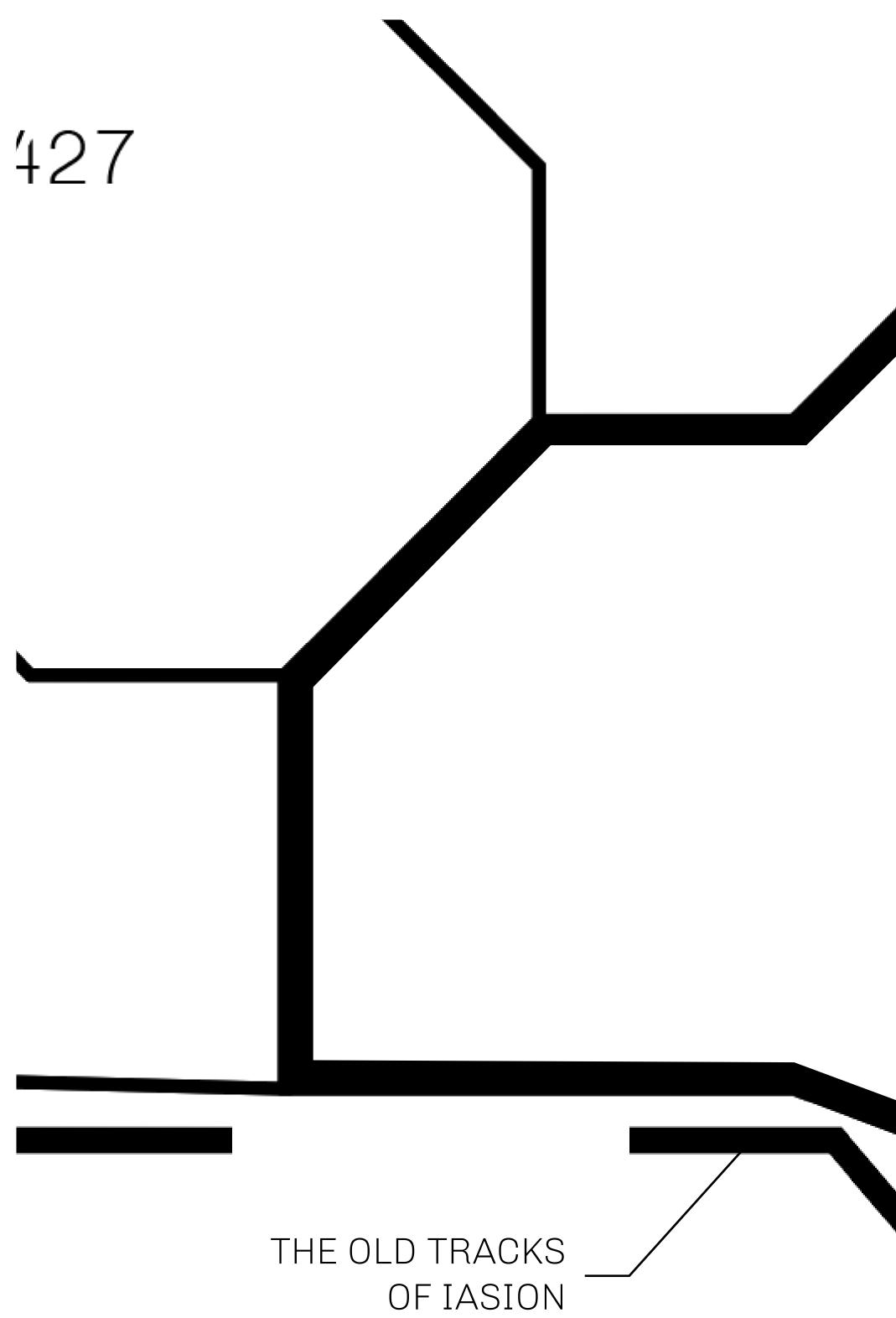
H.M. LNFT Land Registr

ADMINISTRATIVE AREA

OWNER ENTITLEMENT

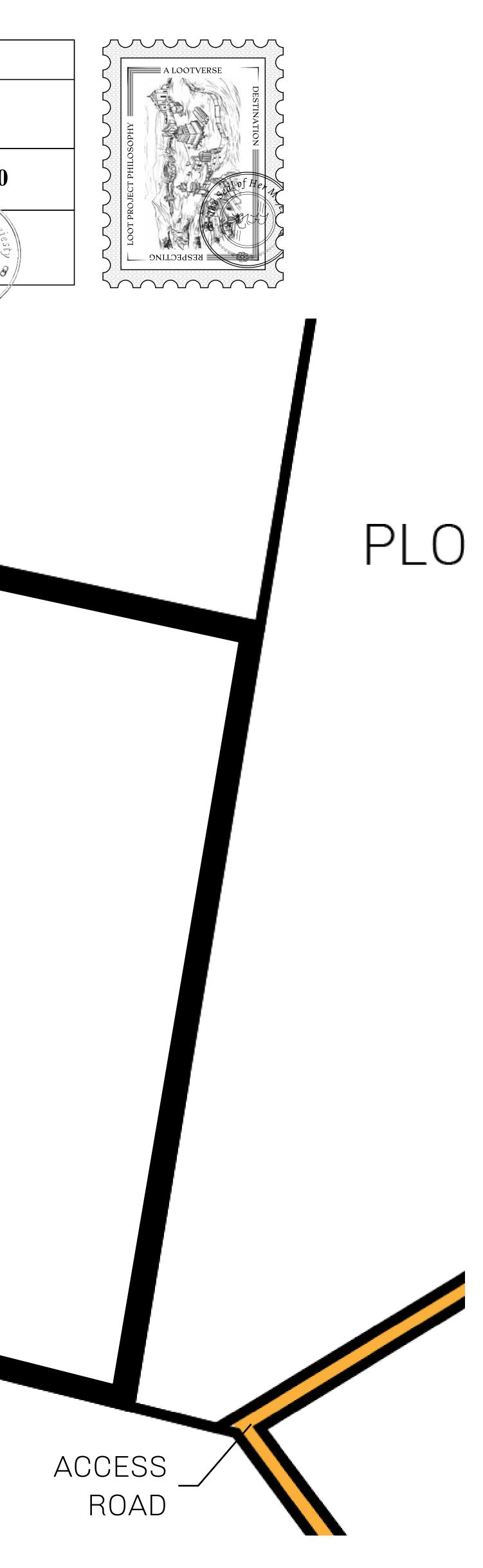
ISLE OF

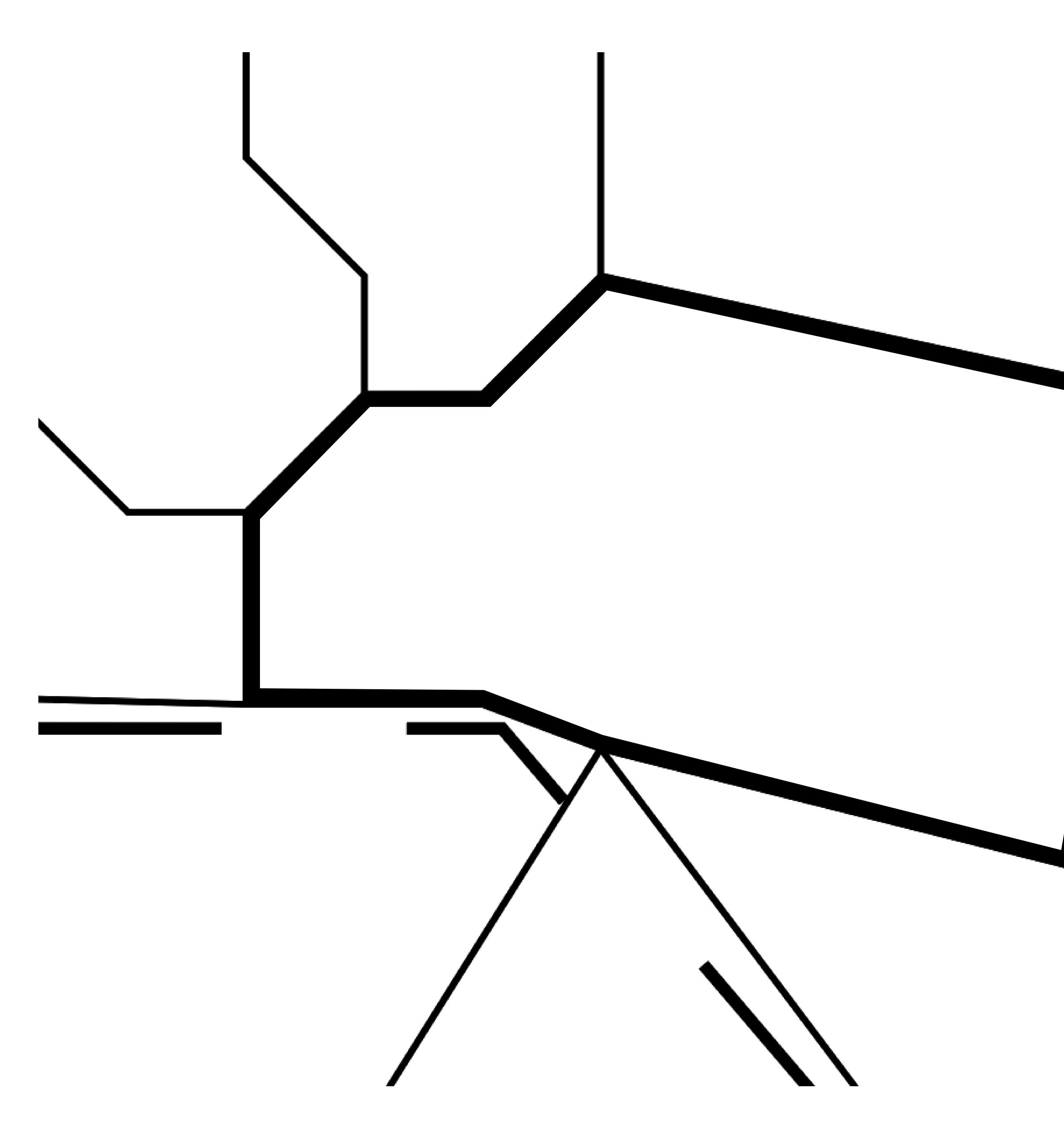
Type W-IOF: S (rewarded in C



TITLE NUMBER			
/50000			
ed			
in the second			

PLOT F022 BOUNDARY: 2.77 KM





OFFICIAL PERSPECTIVE SHEET FOR FILING

Indicate vantage point for each drawing. Copy and mark each sheet required prior to filing.

Guide - Vantage point should be indicated as shown in the diagram:

