







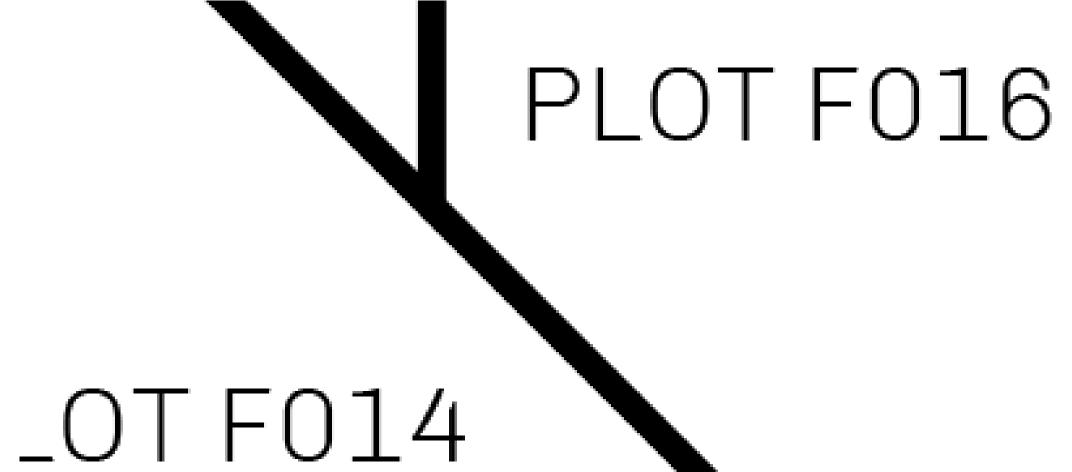
### H.M. LNFT Land Registry

ADMINISTRATIVE AREA

OWNER ENTITLEMENT

**ISLE OF** 


Type W-IOF: S (rewarded in C

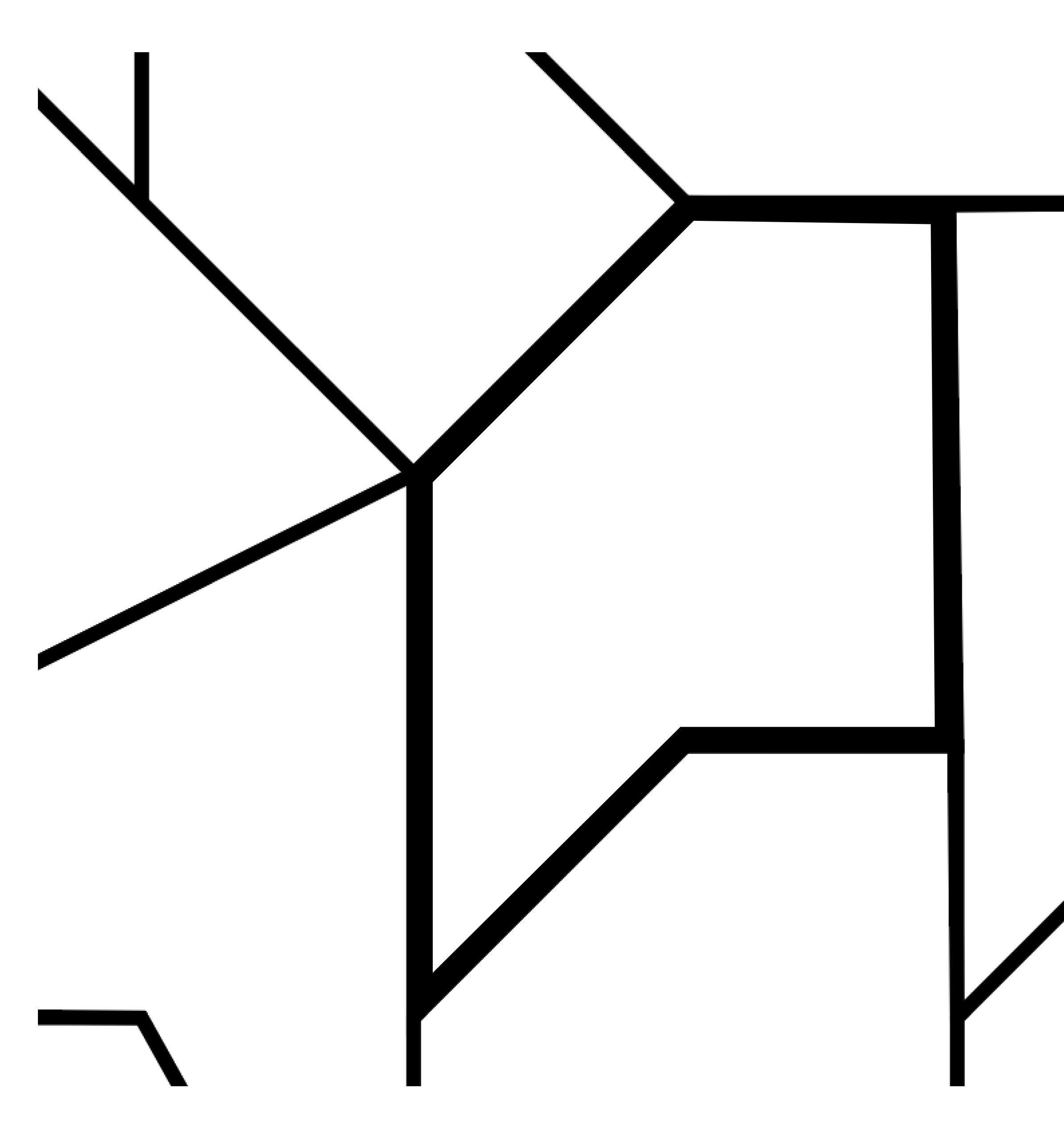


# PLOT F013

	TITLE NUMBER <b>F015-221121</b>			
y				
FUND	ISSUED	22 November 2021	Jo.	SCALE 1/50000
Share of 0.1% Credits); Mint		sales based on numb ries	er of NFT S	Stories minted

## PLOT F015 BOUNDARY: 1.13 KM





**OFFICIAL PERSPECTIVE SHEET FOR FILING** Indicate vantage point for each drawing. Copy and mark each sheet required prior to filing.

Guide - Vantage point should be indicated as shown in the diagram:

